

UC BERKELEY PARKING AND TRANSPORTATION

- ▶ 1995 University Ave #110, Berkeley, CA 94720
- ▶ (510) 643-7701 ▶ pt.berkeley.edu

TABLE OF CONTENTS

ntroduction	3
ClassPass Program	4
Bear Transit and Night Safety Services	6
Гhe LOOP	15
AC Transit	24
Bay Area Rapid Transit (BART)	35
Micromobility	40
Jsing a Car in Berkeley	46
ntercity Travel	53
Apps to Download	59
Contact Information, Hiring Opportunities	61

ABOUT US

The UC Berkeley Parking and Transportation Department provides a full range of parking and transportation services, serving a diverse community of more than 40,000 students and 15,000 faculty and staff in the City of Berkeley, at the heart of the San Francisco Bay Area.

OUR VISION

In support of the University's core academic and public service mission, Parking and Transportation is dedicated to delivering transportation systems that complement long-term growth and development, and enhance and protect the physical attributes of the campus and surrounding area.

OUR MISSION

We aim to improve the quality of life for the UC Berkeley community by providing safe, convenient, and well maintained parking and transportation options, while promoting and facilitating alternative modes of transportation.

CONTACT

Services 1995 University Ave #110,
Berkeley, CA 94720-5746

Parking Office Hours: 7:30 am -4:00 pm
Customer Service & Permit Services:
(510) 643-7701, prktrans@berkeley.edu

Bicycle Registration: (510) 642-6760
Invited Guests: (510) 643-7701

Event Services: (510) 642-5401

eventprk@berkeley.edu

Campus Transit Services: (510) 643-5708

Lost and Found: (510) 642-6760

UC Berkeley Parking and Transportation

Citations Services & Appeals: ucappeal@berkeley.edu
Alternative Transportation: (510) 664-7268, berkeleymoves@berkeley.edu

RESOURCES

UC Berkeley Parking and Transportation Services: pt.berkeley.edu/home

Maps of Transit, Parking, and more: pt.berkeley.edu/maps

UCPD: (510) 642-6760

Bear Walk: (510)642-9255

AC Transit: actransit.org/

Lyft Bay Wheels: lyft.com/bikes/bay-wheels 511 SF Bay: 511.org

CLASSPASS PROGRAM

Students receive personal Clipper Cards that are given out by New Student Services during orientation. Clipper Cards are an all-in-one transit card that students can use to access public transit both around the campus and in the greater Bay Area. Clipper Cards provide free service for only AC Transit and Bear Transit, however the card can be loaded with funds to access BART, MUNI, and many other Bay Area transit options. Each year,

UC Berkeley students have taken over 2.5 million rides on AC Transit bus service, greatly reducing the need for students to bring a vehicle to campus.

TRANSPORTATION OPTIONS INCLUDED IN THE CLASSPASS PROGRAM

Bear Transit

Bear Transit is UC Berkeley's shuttle system that operates seven-day a week service around the campus and vicinity. The ClassPass Program gives registered students unlimited rides on Bear Transit buses with the CalıCard. For more information, see section on Bear Transit.

Night Safety

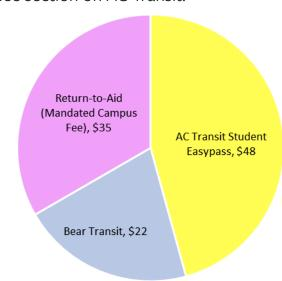
The night safety shuttle is a campus-run service available for free to all Berkeley students. There are two different routes with their own pickup locations around campus and schedules. For more information, see section on Night Safety Services.

AC Transit

The ClassPass Program gives registered students unlimited rides on AC Transit buses with the ClassPass Clipper Card. For more information, see section on AC Transit.

BREAKDOWN OF CLASS PASS FEES

A \$105.00 per semester mandatory fee is assessed of all students, which funds AC Transit and Bear Transit service.



CLASSPASS PROGRAM: OPPORTUNITIES FOR ENGAGEMENT

THE ASSOCIATED STUDENTS OF THE UNIVERSITY OF CALIFORNIA (AUSC) REFERENDUM

The ClassPass Program was initiated in 1999, when the Student Class Pass referendum was approved by 89% of student voters. Since then, the Class Pass program has been renewed through the ClassPass student-initiated fee referendum. The AC Transit/UC Berkeley Class Pass Advisory Committee is the student-run oversight committee for the ClassPass Program where representatives are appointed by the Associated Students of the University of California, Graduate Assembly, as well as students at large who are interested in improving transportation. The Committee works with Staff from UC Berkeley Parking and Transportation to represent student interest in the Class Pass program and ensure the program's long-term effectiveness.

THE CLASSPASS COMMITTEE (CPC)

The Class Pass Committee fosters the partnership between AC Transit and UC Berkeley. The working group provides feedback to any service transit planning changes that affect the campus community while ensuring the Student Class Pass fees embedded in the total tuition cost is spent efficiently. To become a member of the ClassPass Committee, visit the P&T website at **pt.berkeley.edu/StudentEasyPass**

THE MOBILITY AND EQUITY COMMITTEE (MEC)

The purpose of the MEC is to identify and recommend policies, practices and strategies that elevate stronger awareness regarding campus alternative and sustainable transportation initiatives. The MEC is focused on centering a diverse set of perspectives from the UC Berkeley community, including employees and students. MEC discusses project proposals and local & regional programmatic updates to gauge stakeholder input, identifies operational gaps for further improvement, and develops recommendations to help facilitate smooth execution of transit & micromobility programs in and around the UC Berkeley campus. To become a member of the Mobility and Equity Committee, visit the P&T website at pt.berkeley.edu/CPOC.



BEAR TRANSIT

UC Berkeley's shuttle system operates seven-day a week service around the campus and vicinity. Bear Transit provides convenient transportation between campus, Downtown Berkeley BART, parking lots, Clark Kerr campus, the Hill area, residence halls. Students, faculty, and staff can travel for free with their Calı Card; and members of the public may ride for a \$1 fare. All daytime shuttles, P-Line, RFS-Line, and H-Line, are equipped with wheelchair lifts. For more information on Bear Transit, visit pt.berkeley.edu/BearTransit

Hill (H-Line)

- 7:35 a.m. to 7:25 p.m.
- Runs at 30 minute frequencies.
- (The first trip starts and the last two trips start & end at Downtown Berkeley BART Station)

Perimeter (P-line, Clockwise around campus)

- 7:00 a.m. to 7:30 p.m.
- Runs at 30 minute frequencies, last full trip leaves Downtown Berkeley BART at 7:30 p.m.

Central Campus via Hearst Avenue Line (C-Line)

- 6:45 a.m. to 10:45 a.m.; and 4:15 p.m. to 7:15 p.m.
- Runs at 20 minute freguncies

Reverse Perimeter (R Line, Counter-clockwise around campus)

7:00 a.m. to 7:30 p.m.

7

Runs at 30 minute frequencies, last full trip leaves Downtown Berkeley BART at 7:30 p.m.

Real time information is available on the Berkeley App, Transit App, Moovit, and Citymapper.

ROUTE	SERVICES	OPERATION
Perimeter	Outer Perimeter of Campus	7:00am-7:30pm Runs at 30 minute intervals
Central Campus Via Hearst	Central Campus and Northside	6:45am-10:45am; 4:15pm-7:15pm Runs at 20 minute intervals
Hill	Greek Theater and top of the hill	7:35am-7:25pm Runs at 30 minute intervals
Reverse Perimeter	Outer Counter-Clockwise of Campus (South to North)	7:00am-7:30pm Runs at 30 minute intervals

NIGHT SAFETY SERVICES

BEARWALK

Bear Walk is a student-run and UCPD-organized community resource effort to escort students from campus to their residences safely. After a walk request is made, the UCPD dispatches Community Service Officers whom are paid student volunteers to the location of the request to walk you home. You can request a walk online or by phone, up to 15 minutes before you need to meet your escort as they will only wait 5 minutes for you after they arrive at the pickup destination.

Bear Walk services only the immediate area around campus, so this might not be a viable choice for students living further away from campus (but Bear Walk can still escort you to any bus stop nearby). For more information, visit

nightsafety.berkeley.edu/nightsafety/escort

To book a free walking escort call (510) 642-9255 (642-WALK) or visit **BearWalk.berkeley.edu**. Bearwalk service is available between dusk-2:30am.

NIGHT SAFETY SHUTTLE

The night safety shuttle is a campus-run service available for free to all Berkeley students. There are two different routes with their own pickup locations around campus and schedules that run in a more extensive area than Bearwalk, and are more viable for students living further away from campus. To ride, just show the driver your Cal ID.

For more information, visit

nightsafety.berkeley.edu/nightsafety/nightshuttles

NORTHSIDE ROUTE - line N

There are two North Route shuttles that have their own pickup/dropoff locations. Each shuttle starts running from 7:45 pm to 2:15 am on weekdays and Sunday, and from 6:15 to 3:45 am on Saturdays. It runs on approx. 30 minute intervals. Service is based on availability.

SOUTHSIDE ROUTE - line S

South route runs from 7:30pm to midnight on Weekdays, 6:30pm to 4:00am on Saturdays, and 6:30pm to midnight on Sundays. It runs on approx. 15 minute intervals.

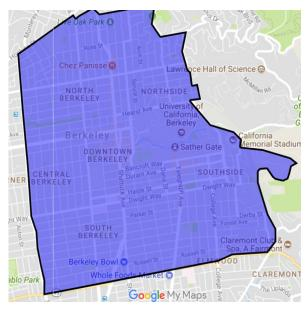
DOOR TO DOOR SERVICES

Intended to bridge the gap between Bearwalk/Safety Shuttle and regular public transit from the earliest morning hours, UCPD offers a door-to-door service in order to get you home safe when other methods fail. UCPD will pick you up via squad car and drop you off safe at home.

Service runs from 3:00 am to 5:00am, and students can be picked up within the same borders as BearWalk. Service is based on availability. For more information, visit nightsafety.berkeley.edu/nightsafety/door2door

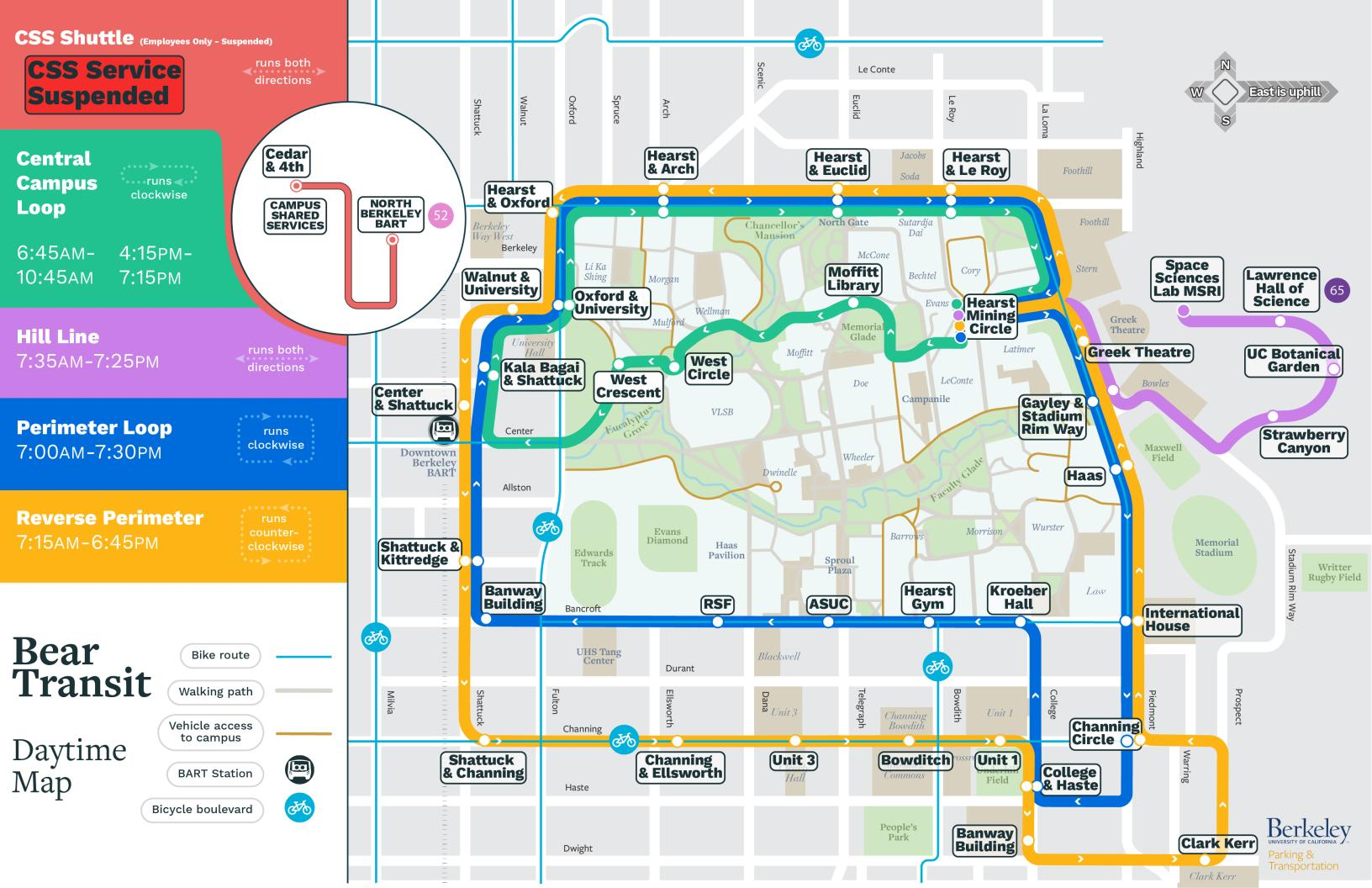


BearWalk service boundary area.



Night Safety Shuttle service area. Please call 15 minutes before your actual pickup time. You can be dropped off anywhere within the blue border.

^{*} Time intervals may vary throughout the day, particularly on the first and last runs of a service period. Please see the schedule for each route for a complete listing of stop times.





Legend

Bear Transit stop

O Kroeber Hall

Bike route

Bicycle boulevard



Walking path

Strawberry Creek

Vehicle access to campus

BART Station



Transfer to AC Transit bus

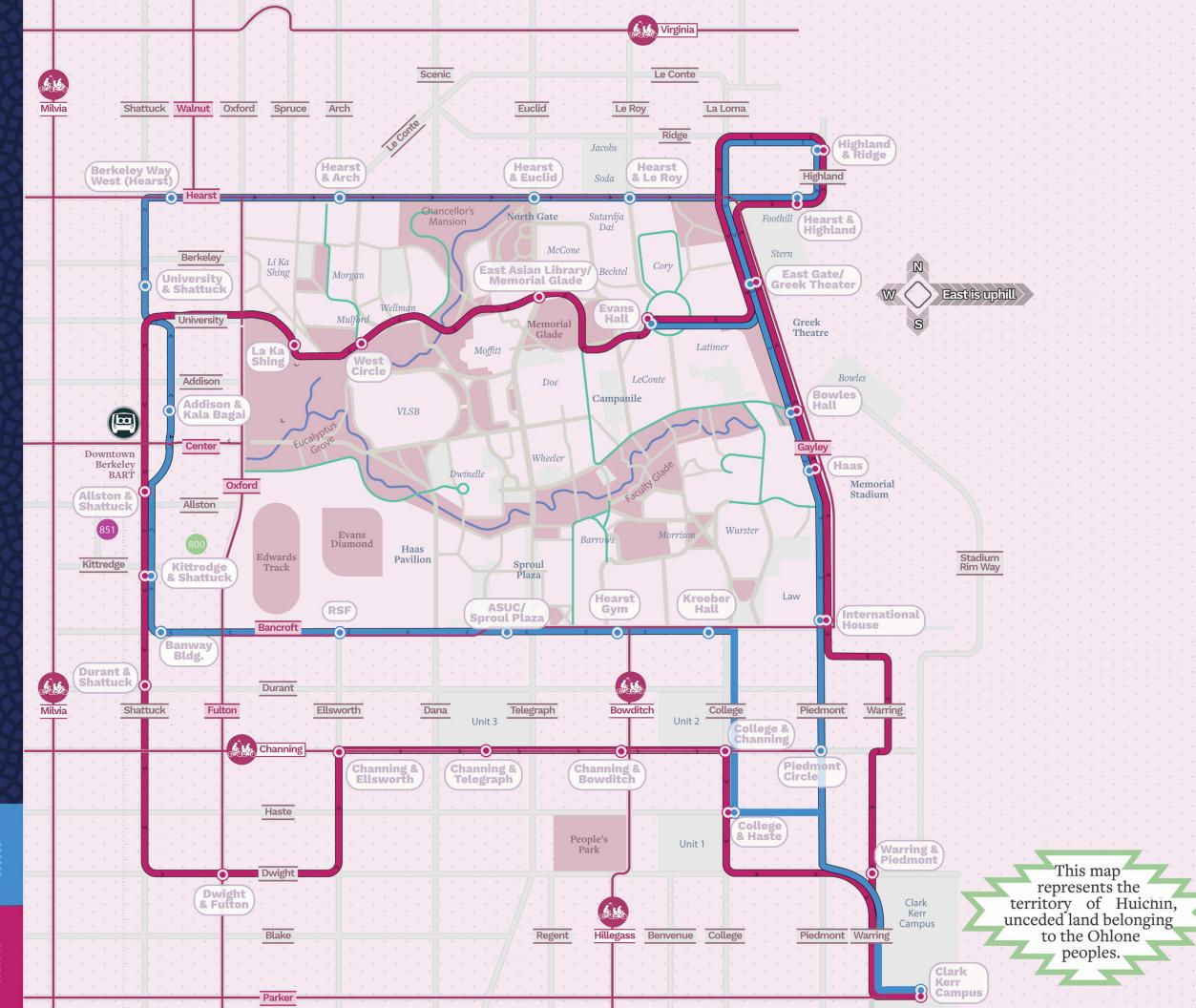


Northside Loop

7:45PM-2:15AM (Monday-Friday) 6:15PM-3:45AM (Sat-Sun) runs clockwise

Southside Loop

7:30PM-3:00AM 6:30PM-3:30AM (Sat-Sun) runs counter clockwise



	Do	W	nh	nill	Ιv			phil lem	ori		G					IJr	niv	⁄eı	rsi	ity	,	Weekdays	
6:35 PM	6:15 PM	5:55 PM	5:35 PM	5:15 PM	4:55 PM	4:35 PM	4:15 PM	0	10:45 AM	10:25 AM	10:05 AM	9:45 AM	9:25 AM	9:05 AM	8:45 AM	8:25 AM	8:05 AM	7:45 AM	7:25 AM	7:05 AM	6:45 AM	Downtown Bart Station Kala Bagai Wy.@ Addison	
6:37 PM	6:17 PM	5:57 PM	5:37 PM	5:17 PM	4:57 PM	4:37 PM	4:17 PM	Service during this time.	10:47 AM	10:27 AM	10:07 AM	9:47 AM	9:27 AM	9:07 AM	8:47 AM	8:27 AM	8:07 AM	7:47 AM	7:27 AM	7:07 AM	6:47 AM	Oxford Street @ University (Board at Berkeley Way)	
S	to	p	C	ilc	S	ec	d.				S	ito	op) (CI	0	S	Э С	I.			Tolman Hall: Hearst Avenue @ Arch Street	
6:41 PM	6:21 PM	6:01 PM	5:41 PM	5:21 PM	5:01 PM	4:41 PM	4:21 PM	Please take AC	10:51 AM	10:31 AM	10:11 AM	9:51 AM	9:31 AM	9:11 AM	8:51 AM	8:31 AM	8:11 AM	7:51 AM	7:31 AM	7:11 AM	6:51 AM	North Gate Hall: Hearst @ Euclid	Central
6:42 PM	6:22 PM	6:02 PM	5:42 PM	5:22 PM	5:02 PM	4:42 PM	4:22 PM	Transit F,	10:52 AM	10:32 AM	10:12 AM	9:52 AM	9:32 AM	9:12 AM	8:52 AM	8:32 AM	8:12 AM	7:52 AM	7:32 AM	7:12 AM	6:52 AM	Cory Hall: Hearst @ LeRoy	Central Campus Line - C
6:45 PM	6:25 PM	6:05 PM	5:45 PM	5:25 PM	5:05 PM	4:45 PM	4:25 PM	52, and 65 and	10:55 AM	10:35 AM	10:15 AM	9:55 AM	9:35 AM	9:15 AM	8:55 AM	8:35 AM	8:15 AM	7:55 AM	7:35 AM	7:15 AM	6:55 AM	Evans Hall	ine - C
6:48 PM	6:28 PM	6:08 PM	5:48 PM	5:28 PM	5:08 PM	4:48 PM	4:28 PM	Bear Transit	10:58 AM	10:38 AM	10:18 AM	9:58 AM	9:38 AM	9:18 AM	8:58 AM	8:38 AM	8:18 AM	7:58 AM	7:38 AM	7:18 AM	6:58 AM	Moffitt Library Memorial Glade Side	
6:50 PM	6:30 PM	6:10 PM	5:50 PM	5:30 PM	5:10 PM	4:50 PM	4:30 PM	Pa	11:00 AM	10:40 AM	10:20 AM	10:00 AM	9:40 AM	9:20 AM	9:00 AM	8:40 AM	8:20 AM	8:00 AM	7:40 AM	7:20 AM	7:00 AM	Life Science Addition: West Circle Side	
6:52 PM	6:32 PM	6:12 PM	5:52 PM	5:32 PM	5:12 PM	4:52 PM	4:32 PM	es	11:02 AM	10:42 AM	10:22 AM	10:02 AM	9:42 AM	9:22 AM	9:02 AM	8:42 AM	8:22 AM	8:02 AM	7:42 AM	7:22 AM	7:02 AM	Li Ka Shing Center: West Crescent Side	

	Up	hil							S	cie	nce	La	b;							l Sp	ace	j		V	/e	eŀ	۲d	ays	5	
6:55PM				Dov	wnt	ow	n te	o Ev	van	s C	ircl	e (d	or [Dov	vnte	OWI	n B	ART)			7:35AM	Street: Depart	@ Addison	Kala Bagai Wy.	BART Station:	Berkeley	Downtown		
7:00PM	6:10PM	5:40PM	5:10PM	4:40PM	4:10PM	3:40PM	3:10PM	2:40PM	2:10PM	1:40PM	1:10PM	12:40PM	12:10PM	11:40AM	11:10AM	10:40AM	10:10AM	9:40AM	9:10AM	8:40AM	8:10AM	7:40AM	art Circle Side	n Mining	Wy. Hearst	on: Evans Hall:	_	<u> </u>		
7:01PM	6:11PM	5:41PM	5:11PM	4:41PM	4:11PM	3:41PM	3:11PM	2:41PM	2:11PM	1:41PM	1:11PM	12:41PM	12:11PM	11:41AM	11:11AM	10:41AM	10:11AM	9:41AM	9:11AM	8:41AM	8:11AM	7:41AM	Rimway	Stadium	Road @	Gayley				
7:05PM	6:15PM	5:45PM	5:15PM	4:45PM	4:15PM	3:45PM	3:15PM	2:45PM	2:15PM	1:45PM	1:15PM	12:45PM	12:15PM	11:45AM	11:15AM	10:45AM	10:15AM	9:45AM	9:15AM	8:45AM	8:15AM	7:45AM	area	Recreational	Canyon	Strawberry				
7:07PM	6:17PM	5:47PM	5:17PM	4:47PM	4:17PM	3:47PM	3:17PM	2:47PM	2:17PM	1:47PM	1:17PM	12:47PM	12:17PM	11:47AM	11:17AM	10:47AM	10:17AM	9:47AM	9:17AM	8:47AM	8:17AM	7:47AM	Garden	UC Botanical						
7:09PM	6:19PM	5:49PM	5:19PM	4:49PM	4:19PM	3:49PM	3:19PM	2:49PM	2:19PM	1:49PM	1:19PM	12:49PM	12:19PM	11:49AM	11:19AM	10:49AM	10:19AM	9:49AM	9:19AM	8:49AM	8:19AM	7:49AM	Science	Hall of	Lawrence					
7:11PM	6:21PM	5:51PM	5:21PM	4:51PM	4:21PM	3:51PM	3:21PM	2:51PM	2:21PM	1:51PM	1:21PM	12:51PM	12:21PM	11:51AM	11:21AM	10:51AM	10:21:AM	9:51AM	9:21AM	8:51AM	8:21AM	7:51AM	Arrive	Lab/MSRI	Sciences	Space				Hill Line - H
7:15PM	6:25PM	5:55PM	5:25PM	4:55PM	4:25PM	3:55PM	3:25PM	2:55PM	2:25PM	1:55PM	1:25PM	12:55PM	12:25PM	11:55AM	11:25AM	10:55AM	10:25:AM	9:55AM	9:25AM	8:55AM	8:25AM	7:55AM	Depart	Lab/MSRI	Sciences	Space				e-H
7:17PM	6:27PM	5:57PM	5:27PM	4:57PM	4:27PM	3:57PM	3:27PM	2:57PM	2:27PM	1:57PM	1:27PM	12:57PM	12:27PM	11:57AM	11:27AM	10:57AM	10:27:AM	9:57AM	9:27AM	8:57AM	8:27AM	7:57AM	Science	Hall of	Lawrence					
7:19PM	6:29PM	M465:5	5:29PM	4:59PM	4:29PM	3:59PM	3:29PM	2:59PM	2:29PM	1:59PM	1:29PM	12:59PM	12:29PM	11:59AM	11:29AM	10:59AM	10:29:AM	9:59AM	9:29AM	8:59AM	8:29AM	7:59AM	Garden	UC Botanical						
7:21PM	6:31PM	6:01PM	5:31PM	5:01PM	4:31PM	4:01PM	3:31PM	3:01PM	2:31PM	2:01PM	1:31PM	1:01PM	12:31PM	12:01PM	11:31AM	11:01AM	10:31:AM	10:01AM	9:31AM	9:01AM	8:31AM	8:01AM	area	Recreational	Canyon	Strawberry				
7:23PM	6:33PM	6:03PM	5:33PM	5:03PM	4:33PM	4:03PM	3:33PM	3:03PM	2:33PM	2:03PM	1:33PM	1:03PM	12:33PM	12:03PM	11:33AM	11:03AM	10:33:AM	10:03AM	9:33AM	9:03AM	8:33AM	8:03AM	Gayley Road	Rimway @	Stadium					
7:25PM	6:35PM	M450:9	5:35PM	5:05PM	4:35PM	4:05PM	3:35PM	3:05PM	2:35PM	2:05PM	1:35PM	1:05PM	12:35PM	12:05PM	11:35AM	11:05AM	10:35:AM	10:05AM	9:35AM	9:05AM	8:35AM	8:05AM	Circle Side	Hearst Mining	Evans Hall:					
7:30PM	6:40PM																						Arrive	Addison Street	Bagai Wy. @	Station: Kala	Berkeley BART	Downtown		

				Do	wr		•			S aı	•									ke	ele	у			Weekdays	
7:00 PM	6:30 PM	6:00 PM	5:30 PM	5:00 PM	4:30 PM	4:00 PM	3:30 PM	3:00 PM	2:30 PM	2:00 PM	1:30 PM	1:00 PM	12:30 PM	12:00 PM	11:30 AM	11:00 AM	10:30 AM	10:00 AM	9:30 AM	9:00 AM	8:30 AM	8:00 AM	7:30 AM	7:00 AM	Downtown Berkeley Bart Station Kala Bagai Wy @ Addison	
7:02 PM	6:32 PM	6:02 PM	5:32 PM	5:02 PM	4:32 PM	4:02 PM	3:32 PM	3:02 PM	2:32 PM	2:02 PM	1:32 PM	1:02 PM	12:32 PM	12:02 PM	11:32 AM	11:02 AM	10:32 AM	10:02 AM	9:32 AM	9:02 AM	8:32 AM	8:02 AM	7:32 AM	7:02	Oxford Street @ University Avenue (Board at Berkeley Way)	
	,	St	0	p	C	lo	SE	ed	d	lu	e	to	•	a	te	W	'a	y I	Pr	'O ,	je	ct			Tolman Hall: Hearst @ Arch Street Eastbound	
7:05 PM	6:35 PM	6:05 PM	5:35 PM	5:05 PM	4:35 PM	4:05 PM	3:35 PM	3:05 PM	2:35 PM	2:05 PM	1:35 PM	1:05 PM	12:35 PM	12:05 PM	11:35 AM	11:05 AM	10:35 AM	10:05 AM	9:35 AM	9:05 AM	8:35 AM	8:05 AM	7:35 AM	7:05 AM	North Gate Hall: Hearst @ Euclid	
7:06 PM	6:36 PM	6:06 PM	5:36 PM	5:06 PM	4:36 PM	4:06 PM	3:36 PM	3:06 PM	2:36 PM	2:06 PM	1:36 PM	1:06 PM	12:36 PM	12:06 PM	11:36 AM	11:06 AM	10:36 AM	10:06 AM	9:36 AM	9:06 AM	8:36 AM	8:06 AM	7:36 AM	7:06 AM	Cory Hall: Hearst @ LeRoy	
7:08 PM	6:38 PM	6:08 PM	5:38 PM	5:08 PM	4:38 PM	4:08 PM	3:38 PM	3:08 PM	2:38 PM	2:08 PM	1:38 PM	1:08 PM	12:38 PM	12:08 PM	11:38 AM	11:08 AM	10:38 AM	10:08 AM	9:38 AM	9:08 AM	8:38 AM	8:08 AM	7:38 AM	7:08 AM	Evans Hall: - Mining Circle	
7:10 PM	6:40 PM	6:10 PM	5:40 PM	5:10 PM	4:40 PM	4:10 PM	3:40 PM	3:10 PM	2:40 PM	2:10 PM	1:40 PM	1:10 PM	12:40 PM	12:10 PM	11:40 AM	11:10 AM	10:40 AM	10:10 AM	9:40 AM	9:10 AM	8:40 AM	8:10 AM	7:40 AM	7:10 AM	Gayley Road @ Stadium Rimway	
7:11 PM	6:41 PM	6:11 PM	5:41 PM	5:11 PM	4:41 PM	4:11 PM	3:41 PM	3:11 PM	2:41 PM	2:11 PM	1:41 PM	1:11 PM	12:41 PM	12:11 PM	11:41 AM	11:11 AM	10:41 AM	10:11 AM	9:41 AM	9:11 AM	8:41 AM	8:11 AM	7:41 AM	7:11 AM	Haas School of Business: Piedmont Av	Perir
7:12 PM	6:42 PM	6:12 PM	5:42 PM	5:12 PM	4:42 PM	4:12 PM	3:42 PM	3:12 PM	2:42 PM	2:12 PM	1:42 PM	1:12 PM	12:42 PM	12:12 PM	11:42 AM	11:12 AM	10:42 AM	10:12 AM	9:42 AM	9:12 AM	8:42 AM	8:12 AM	7:42 AM	7:12 AM	Piedmont @ Bancroft Way	Perimeter Li
7:14 PM	6:44 PM	6:14 PM	5:44 PM	5:14 PM	4:44 PM	4:14 PM	3:44 PM	3:14 PM	2:44 PM	2:14 PM	1:44 PM	1:14 PM	12:44 PM	12:14 PM	11:44 AM	11:14 AM	10:44 AM	10:14 AM	9:44 AM	9:14 AM	8:44 AM	8:14 AM	7:44 AM	7:14 AM	Piedmont @Channing Southbound	ne - P
7:18 PM	6:48 PM	6:18 PM	5:48 PM	5:18 PM	4:48 PM	4:18 PM	3:48 PM	3:18 PM	2:48 PM	2:18 PM	1:48 PM	1:18 PM	12:48 PM	12:18 PM	11:48 AM	11:18 AM	10:48 AM	10:18 AM	9:48 AM	9:18 AM	8:48 AM	8:18 AM	7:48 AM	7:18 AM	Unit-2: College/Haste Northbound	
7:20 PM	6:50 PM	6:20 PM	5:50 PM	5:20 PM	4:50 PM	4:20 PM	3:50 PM	3:20 PM	2:50 PM	2:20 PM	1:50 PM	1:20 PM	12:50 PM	12:20 PM	11:50 AM	11:20 AM	10:50 AM	10:20 AM	9:50 AM	9:20 AM	8:50 AM	8:20 AM	7:50 AM	7:20 AM	Kroeber Hall Bancroft @ College	
7:21 PM	6:51 PM	6:21 PM	5:51 PM	5:21 PM	4:51 PM	4:21 PM	3:51 PM	3:21 PM	2:51 PM	2:21 PM	1:51 PM	1:21 PM	12:51 PM	12:21 PM	11:51 AM	11:21 AM	10:51 AM	10:21 AM	9:51 AM	9:21 AM	8:51 AM	8:21 AM	7:51 AM	7:21 AM	Hearst Memorial Gym: Bancroft Way @ Bowditch	
7:23 PM	6:53 PM	6:23 PM	5:53 PM	5:23 PM	4:53 PM	4:23 PM	3:53 PM	3:23 PM	2:53 PM	2:23 PM	1:53 PM	1:23 PM	12:53 PM	12:23 PM	11:53 AM	11:23 AM	10:53 AM	10:23 AM	9:53 AM	9:23 AM	8:53 AM	8:23 AM	7:53 AM	7:23 AM	ASUC: Bancroft Way @ Telegraph Avenue	
7:25 PM	6:55 PM	6:25 PM	5:55 PM	5:25 PM	4:55 PM	4:25 PM	3:55 PM	3:25 PM	2:55 PM	2:25 PM	1:55 PM	1:25 PM	12:55 PM	12:25 PM	11:55 AM	11:25 AM	10:55 AM	10:25 AM	9:55 AM	9:25 AM	8:55 AM	8:25 AM	7:55 AM	7:25 AM	RSF: Bancroft Way @ Ellsworth Street	
7:27 PM	6:57 PM	6:27 PM	5:57 PM	5:27 PM	4:57 PM	4:27 PM	3:57 PM	3:27 PM	2:57 PM	2:27 PM	1:57 PM	1:27 PM	12:57 PM	12:27 PM	11:57 AM	11:27 AM	10:57 AM	10:27 AM	9:57 AM	9:27 AM	8:57 AM	8:27 AM	7:57 AM	7:27 AM	Bancroft Way @ Shattuck Avenue	
7:28 PM	6:58 PM	6:28 PM	5:58 PM	5:28 PM	4:58 PM	4:28 PM	3:58 PM	3:28 PM	2:58 PM	2:28 PM	1:58 PM	1:28 PM	12:58 PM	12:28 PM	11:58 AM	11:28 AM	10:58 AM	10:28 AM	9:58 AM	9:28 AM	8:58 AM	8:28 AM	7:58 AM	7:28 AM	Shattuck Avenue@ Kittredge Street Northbound	

			U	ph	ill	٧	ia										10	a'	yle	ey.	;						We	eko	day	S			
6:4	6:1	5:4	5:1	4:4	4:1	3:4	Г	Π		hi ائظ		Г		Ι	Ι	Τ	10:1	9:4	9:1	8:4	8:1	7:4	7:1	Walg	\$	₽	Av	Sha	Stat	B,	Berl	Dow	
6:45 PM	6:15 PM 6	5:45 PM	5:15 PM	4:45 PM 4	4:15 PM 4	3:45 PM 3	3:15 PM :	2:45 PM	2:15 PM 2	1:45 PM 1	1:15 PM 1	12:45 PM 1	12:15 PM 1	11:45 AM 1	11:15 AM 1	10:45 AM 1	10:15 AM 1	9:45 AM	9:15 AM 9	8:45 AM 8	8:15 AM 8	7:45 AM	7:15 AM 7	Walgreen's Southbound	Way,	Allston @	Ave @	Shattuck S	Station -	BART	Berkeley	Downtown	
	6:16 PM	5:46 PM	5:16 PM	4:46 PM	4:16 PM	3:46 PM	3:16 PM	2:46 PM	2:16 PM	1:46 PM	1:16 PM	12:46 PM	12:16 PM	11:46 AM	11:16 AM	10:46 AM	10:16 AM	9:46 AM	9:16 AM	8:46 AM	8:16 AM	7:46 AM	7:16 AM	uthbound	Street	@Kittredge	Avenue	Shattuck					
	6:18 PM	5:48 PM	5:18 PM	4:48 PM	4:18 PM	3:48 PM	3:18 PM	2:48 PM	2:18 PM	1:48 PM	1:18 PM	12:48 PM	12:18 PM	11:48 AM	11:18 AM	10:48 AM	10:18 AM	9:48 AM	9:18 AM	8:48 AM	8:18 AM	7:48 AM	7:18 AM	Avenue	Shattuck	Way @	Channing	Hall -	Residence	Manville			
	6:19 PM	5:49 PM	5:19 PM	4:49 PM	4:19 PM	3:49 PM	3:19 PM	2:49 PM	2:19 PM	1:49 PM	1:19 PM	12:49 PM	12:19 PM	11:49 AM	11:19 AM	10:49 AM	10:19 AM	9:49 AM	9:19 AM	8:49 AM	8:19 AM	7:49 AM	7:19 AM	Street	Ellsworth	Way @	Channing	Structure,	Parking	Ellsworth			
	6:20 PM	5:50 PM	5:20 PM	4:50 PM	4:20 PM	3:50 PM	3:20 PM	2:50 PM	2:20 PM	1:50 PM	1:20 PM	12:50 PM	12:20 PM	11:50 AM	11:20 AM	10:50 AM	10:20 AM	9:50 AM	9:20 AM	8:50 AM	8:20 AM	7:50 AM	7:20 AM	Avenue	Telegraph	Way @	Channing	Hall -	Residence	Unit 3			
	6:21 PM	5:51 PM	5:21 PM	4:51 PM	4:21 PM	3:51 PM	3:21 PM	2:51 PM	2:21 PM	1:51 PM	1:21 PM	12:51 PM	12:21 PM	11:51 AM	11:21 AM	10:51 AM	10:21 AM	9:51 AM	9:21 AM		8:21 AM	7:51 AM	7:21 AM	Street	າ Bowditch	Way @	Channing		Ф				
	1 6:22 PM	1 5:52 PM	1 5:22 PM	1 4:52 PM	1 4:22 PM	1 3:52 PM	3:22 PM	1 2:52 PM	1 2:22 PM	1:52 PM	1:22 PM	M 12:52 PM	M 12:22 PM	M 11:52 AM	M 11:22 AM	M 10:52 AM	M 10:22 AM	1 9:52 AM	1 9:22 AM	4 8:52 AM	4 8:22 AM	7:52 AM	7:22 AM		h College	Way @	g Channing	Hall -	Residence	Unit 1			
	M 6:24 PM	M 5:54 PM	M 5:24 PM	M 4:54 PM	M 4:24 PM	M 3:54 PM	M 3:24 PM	M 2:54 PM	M 2:24 PM	M 1:54 PM	M 1:24 PM	M 12:54 PM	M 12:24 PM	M 11:54 AM	M 11:24 AM	M 10:54 AM	M 10:24 AM	M 9:54 AM	M 9:24 AM	M 8:54 AM	M 8:24 AM	M 7:54 AM	M 7:24 AM	e Southbound	e Haste Street	Avenue @	ng College	Hall -	ice Residence	Unit 2			
	L													H								<u> </u>							ence	: 2			Re
	6:25 PM 6	5:55 PM 5	5:25 PM 5	4:55 PM 4	4:25 PM 4	3:55 PM 3	3:25 PM 3	2:55 PM 2	2:25 PM 2	1:55 PM 1	1:25 PM 1	12:55 PM 12	12:25 PM 12	11:55 AM 11	11:25 AM 11	10:55 AM 10	10:25 AM 10	9:55 AM 9	9:25 AM 9	┢	8:25 AM 8	7:55 AM 7	7:25 AM 7	Street Nor	Prospect	Way @ Ch	Dwight Av	Pi					verse
	6:27 PM	5:57 PM	5:27 PM	4:57 PM	4:27 PM	3:57 PM	3:27 PM	2:57 PM	2:27 PM	1:57 PM	1:27 PM	12:57 PM	12:27 PM	11:57 AM	11:27 AM	10:57 AM	10:27 AM	9:57 AM	9:27 AM	┝	8:27 AM	7:57 AM	7:27 AM	thbound N	Way	Channing	Avenue @ /	Piedmont					Perimo
	6:28 PM	5:58 PM	5:28 PM	4:58 PM	4:28 PM	3:58 PM	3:28 PM	2:58 PM	2:28 PM	1:58 PM	1:28 PM	12:58 PM	12:28 PM	11:58 AM	11:28 AM	10:58 AM	10:28 AM	9:58 AM	9:28 AM	8:58 AM	8:28 AM	7:58 AM	7:28 AM	orthbound	Way	Bancroft	Avenue @	Piedmont	I-House -				Reverse Perimeter Line -
	6:29 PM	5:59 PM	5:29 PM	4:59 PM	4:29 PM	3:59 PM	3:29 PM	2:59 PM	2:29 PM	1:59 PM	1:29 PM	12:59 PM	12:29 PM	11:59 AM	11:29 AM	10:59 AM	10:29 AM	9:59 AM	9:29 AM	8:59 AM	8:29 AM	7:59 AM	7:29 AM	Northbound	Avenue,	Piedmont	Business	of	School	Haas			_
	6:30 PM	6:00 PM	5:30 PM	5:00 PM	4:30 PM	4:00 PM	3:30 PM	3:00 PM	2:30 PM	2:00 PM	1:30 PM	1:00 PM	12:30 PM	12:00 AM	11:30 AM	11:00 AM	10:30 AM	10:00 AM	9:30 AM	9:00 AM	8:30 AM	8:00 AM	7:30 AM	Northbound Northbound Northbound	Ave	Piedmont	Rim @	Stadium	Hall	Bowles			R Line
	6:33 PM	6:03 PM	5:33 PM	5:03 PM	4:33 PM	4:03 PM	3:33 PM	3:03 PM	2:33 PM	2:03 PM	1:33 PM	1:03 PM	12:33 PM	12:03 PM	11:33 AM	11:03 AM	10:33 AM	10:03 AM	9:33 AM	_	8:33 AM	8:03 AM	7:33 AM	າd Evans Hall									
	1 6:34 PM	1 6:04 PM	1 5:34 PM	1 5:04 PM	1 4:34 PM	1 4:04 PM	1 3:34 PM		1 2:34 PM	1 2:04 PM	1:34 PM	1:04 PM	И 12:34 PM	И 12:04 PM	И 11:34 AM	И 11:04 AM	И 10:34 AM	И 10:04 AM	9:34 AM		8:34 AM	1 8:04 AM	7:34 AM	all Northbo	Gayley Road	Theater-	Greek						
	M 6:35 PM	M 6:05 PM	M 5:35 PM	M 5:05 PM	W 4:35 PM	И 4:05 PM	M 3:35 PM	М 3:05 PM	M 2:35 PM	M 2:05 PM	M 1:35 PM	И 1:05 PM	M 12:35 PM	M 12:05 PM	M 11:35 AM	M 11:05 AM	M 10:35 AM	M 10:05 AM	M 9:35 AM		M 8:35 AM	M 8:05 AM	M 7:35 AM	Northbound Westbound	oad Avenue	r- LeRoy	Avenue @	Hearst	Cory Hall -				
	⊢				_									H								-		ound West									
	6:36 PM 6	6:06 PM 6	5:36 PM !	5:06 PM	4:36 PM 4	4:06 PM 4	3:36 PM :	3:06 PM	2:36 PM 2	2:06 PM 2	1:36 PM 1	1:06 PM	12:36 PM 1	12:06 PM 1	11:36 AM 1	11:06 AM 1	10:36 AM 1	10:06 AM 1	9:36 AM	9:06 AM	8:36 AM 8	8:06 AM 8	7:36 AM	Westbound We	Avenue,	Euclid	Avenue @ Av	Hearst	North Gate Tol				
	6:37 PM	6:07 PM	5:37 PM	5:07 PM	4:37 PM	4:07 PM	3:37 PM	3:07 PM	2:37 PM	2:07 PM	1:37 PM	1:07 PM	12:37 PM	12:07 PM	11:37 AM	11:07 AM	10:37 AM	10:07 AM	9:37 AM	9:07 AM	8:37 AM	8:07 AM	7:37 AM	Westbound	Street	Arch	Avenue @	Hearst	Tolman Hall	_			
	6:39 PM	6:09 PM	5:39 PM	5:09 PM	4:39 PM	4:09 PM	3:39 PM	3:09 PM	2:39 PM	2:09 PM	1:39 PM	1:09 PM	12:39 PM	12:09 PM	11:39 AM	11:09 AM	10:39 AM	10:09 AM	9:39 AM	9:09 AM	8:39 AM	8:09 AM	7:39 AM	Avenue	Hearst	Street @	Oxford	Bldg-	Genomics	nnovative			
				S	T	OF	o -	ΓΕ	N	1P	O	R	ΑI	RI	LY	′ (CL	0	SE	D				Avenue	Walnut	Avenue @	University						
	6:43 PM	6:13 PM	5:43 PM	5:13 PM	4:43 PM	4:13 PM	3:43 PM	3:13 PM	2:43 PM	2:13 PM	1:43 PM	1:13 PM	12:43 PM	12:13 PM	11:43 AM	11:13 AM	10:43 AM	10:13 AM	9:43 AM	9:13 AM	8:43 AM	8:13 AM	7:43 AM	Walgreen's	Way,	Allston	Ave @	Shattuck	Station -	BART	Berkeley	Downtown	

С	lo	ck	wis	se	fro			ie l				w	n E	3er	ke	le	y	Weekends	
3:15 AM	2:45 AM	2:15 AM	1:45 AM	1:15 AM	12:45 AM	12:15 AM	11:45 PM	11:15 PM	10:45 PM	10:15 PM	9:45 PM	9:15 PM	8:45 PM	8:15 PM	7:45 PM	7:15 PM	6:45 PM	Downtown Berkeley Bart: Kala Bagai @ Addison	
3:17 AM	2:47 AM	2:17 AM	1:47 AM	1:17 AM	12:47 AM	12:17 AM	11:47 PM	11:17 PM	10:47 PM	10:17 PM	9:47 PM	9:17 PM	8:47 PM	8:17 PM	7:47 PM	7:17 PM	6:47 PM	University @ Shattuck	
3:18 AM	2:48 AM	2:18 AM	1:48 AM	1:18 AM	12:48 AM	12:18 AM	11:48 PM	11:18 PM	10:48 PM	10:18 PM	9:48 PM	9:18 PM	8:48 PM	8:18 PM	7:48 PM	7:18 PM	6:48 PM	Hearst @ Shattuck	
			5	S 1	tc)	O	C		C)5	S C	90	k				Tolman Hall: Hearst @ Arch Eastbound	
3:20 AM	2:50 AM	2:20 AM	1:50 AM	1:20 AM	12:50 AM	12:20 AM	11:50 PM	11:20 PM	10:50 PM	10:20 PM	9:50 PM	9:20 PM	8:50 PM	8:20 PM	7:50 PM	7:20 PM	6:50 PM	North Gate Hall: Hearst @ Euclid Eastbound	
3:21 AM	2:51 AM	2:21 AM	1:51 AM	1:21 AM	12:51 AM	12:21 AM	11:51 PM	11:21 PM	10:51 PM	10:21 PM	9:51 PM	9:21 PM	8:51 PM	8:21 PM	7:51 PM	7:21 PM	6:51 PM	Cory Hall: Hearst @ LeRoy Eastbound	
3:22 AM	2:52 AM	2:22 AM	1:52 AM	1:22 AM	12:52 AM	12:22 AM	11:52 PM	11:22 PM	10:52 PM	10:22 PM	9:52 PM	9:22 PM	8:52 PM	8:22 PM	7:52 PM	7:22 PM	6:52 PM	Foothill Student Housing: Hearst Avenue	light
3:23 AM	2:53 AM	2:23 AM	1:53 AM	1:23 AM	12:53 AM	12:23 AM	11:53 PM	11:23 PM	10:53 PM	10:23 PM	9:53 PM	9:23 PM	8:53 PM	8:23 PM	7:53 PM	7:23 PM	6:53 PM	Highland Place @ Ridge Road	Safe
3:25 AM	2:55 AM	2:25 AM	1:55 AM	1:25 AM	12:55 AM	12:25 AM	11:55 PM	11:25 PM	10:55 PM	10:25 PM	9:55 PM	9:25 PM	8:55 PM	8:25 PM	7:55 PM	7:25 PM	6:55 PM	Evans Hall	₹ -
3:26 AM	2:56 AM	2:26 AM	1:56 AM	1:26 AM	12:56 AM	12:26 AM	11:56 PM	11:26 PM	10:56 PM	10:26 PM	9:56 PM	9:26 PM	8:56 PM	8:26 PM	7:56 PM	7:26 PM	6:56 PM	East Gate Gayley Road @ University Drive	Safety - North
3:27 AM	2:57 AM	2:27 AM	1:57 AM	1:27 AM	12:57 AM	12:27 AM	11:57 PM	11:27 PM	10:57 PM	10:27 PM	9:57 PM	9:27 PM	8:57 PM	8:27 PM	7:57 PM	7:27 PM	6:57 PM	Gayley Road @ Stadium Rimway	1 Side
3:28 AM	2:58 AM	2:28 AM	1:58 AM	1:28 AM	12:58 AM	12:28 AM	11:58 PM	11:28 PM	10:58 PM	10:28 PM	9:58 PM	9:28 PM	8:58 PM	8:28 PM	7:58 PM	7:28 PM	6:58 PM	Haas School of Business: Piedmont Avenue	Line
3:29 AM	2:59 AM	2:29 AM	1:59 AM	1:29 AM	12:59 AM	12:29 AM	11:59 PM	11:29 PM	10:59 PM	10:29 PM	9:59 PM	9:29 PM	8:59 PM	8:29 PM	7:59 PM	7:29 PM	6:59 PM	Piedmont Avenue @ Bancroft Way	(Week
3:31 AM	3:01 AM	2:31 AM	2:01 AM	1:31 AM	1:01 AM	12:31 AM	12:01 AM	11:31 PM	11:01 PM	10:31 PM	10:01 PM	9:31 PM	9:01 PM	8:31 PM	8:01 PM	7:31 PM	7:01 PM	Piedmont @ Channing Way	eekend Evenings)
3:33 AM	3:03 AM	2:33 AM	2:03 AM	1:33 AM	1:03 AM	12:33 AM	12:03 AM	11:33 PM	11:03 PM	10:33 PM	10:03 PM	9:33 PM	9:03 PM	8:33 PM	8:03 PM	7:33 PM	7:03 PM	Clark Kerr Campus @ Horseshoe	veni
3:35 AM	3:05 AM	2:35 AM	2:05 AM	1:35 AM	1:05 AM	12:35 AM 12:37	12:05 AM	11:35 PM	11:05 PM	10:35 PM	10:05 PM	9:35 PM	9:05 PM	8:35 PM	8:05 PM	7:35 PM	7:05 PM	Unit-2: College @ Haste	ngs) -
3:37 AM	3:07 AM	2:37 AM	2:07 AM	1:37 AM	1:07 AM	12:37 AM	12:07 AM	11:37 PM	11:07 PM	PM 10:37 PM	10:07 PM	9:37 PM	9:07 PM	8:37 PM	8:07 PM	7:37 PM	7:07 PM	Kroeber Hall; Bancroft @ College	Ż
3:38 AM	3:08 AM	2:38 AM	2:08 AM	1:38 AM	1:08 AM	12:38 AM	12:08 AM	11:38 PM	11:08 PM	10:38 PM	10:08 PM	9:38 PM	9:08 PM	8:38 PM	8:08 PM	7:38 PM	7:08 PM	Hearst Memorial Gym: Bancroft @ Bowditch	
3:39 AM	3:09 AM	2:39 AM	2:09 AM	1:39 AM	1:09 AM	12:39 AM	12:09 AM 12:10 AM	11:39 PM	11:09 PM	10:38 PM 10:39 PM 10:40 PM	10:08 PM 10:09 PM 10:10 PM	9:39 PM	9:09 PM	8:39 PM	8:09 PM	7:39 PM	7:09 PM	ASUC: Bancroft Way @ Telegraph Avenue	
3:40 AM	3:10 AM	2:40 AM	2:10 AM	1:40 AM	1:10 AM	12:40 AM		11:40 PM	11:10 PM		10:10 PM	9:40 PM	9:10 PM	8:40 PM	8:10 PM	7:40 PM	7:10 PM	Rec Sport Facility Bancroft/ Ellsworth	
3:41 AM	3:11 AM	2:41 AM	2:11 AM	1:41 AM	1:11 AM	12:41 AM	12:11 AM	11:41 PM	11:11 PM	10:41 PM	10:11 PM	9:41 PM	9:11 PM	8:41 PM	8:11 PM	7:41 PM	7:11 PM	Bancroft @ Shattuck	
3:42 AM	3:12 AM	2:42 AM	2:12 AM	1:42 AM	1:12 AM	12:42 AM	12:12 AM	11:42 PM	11:12 PM	10:42 PM	10:12 PM	9:42 PM	9:12 PM	8:42 PM	8:12 PM	7:42 PM	7:12 PM	Shattuck @ Kittredge	
3:43 AM	3:13 AM	2:43 AM	2:13 AM	1:43 AM	1:13 AM	12:43 AM	12:13 AM	11:43 PM	11:13 PM	10:43 PM	10:13 PM	9:43 PM	9:13 PM	8:43 PM	8:13 PM	7:43 PM	7:13 PM	Downtown Berkeley Bart Station Kala Bagai @ Addison	

CI	ock	wis	e fr	om	th.	e Do	owr	ntov	wn	Ber	kel	ey	Weekdays	
1:45 AM	1:15 AM	12:45 AM	12:15 AM	11:45 PM	11:15 PM	10:45 PM	10:15 PM	9:45 PM	9:15 PM	8:45 PM	8:15 PM	7:45 PM	Downtown Berkeley Bart Kala Bagai	
1:47 AM	1:17 AM	12:47 AM	12:17 AM	11:47 PM	11:17 PM	10:47 PM	10:17 PM	9:47 PM	9:17 PM	8:47 PM	8:17 PM	7:47 PM	Downtown Berkeley Bart Kala Bagai University Hearst @ @ Shattuck Shattuck	
1:48 AM	1:18 AM	12:48 AM	12:18 AM	11:48 PM	11:18 PM	10:48 PM	10:18 PM	9:48 PM	9:18 PM	8:48 PM	8:18 PN	7:48 PM	Hearst @	
<u></u>			to				•		•				Tolman Hall: Hearst @ Arch Eastbound	
1:50 AM	1:20 AM	12:50 AM	12:20 AM	11:50 PM	11:20 PM	10:50 PM	10:20 PM	9:50 PM	9:20 PM	8:50 PM	8:20 PM	7:50 PM	North Gate Hall: Hearst @ Euclid Eastbound	
1:51 AM	1:21 AM	12:51 AM	12:21 AM	11:51 PM	11:21 PM	10:51 PM	10:21 PM	9:51 PM	9:21 PM	8:51 PM	8:21 PM	7:51 PM	Cory Hall: Hearst @ LeRoy	
1:52 AM	1:22 AM	12:52 AM	12:22 AM	11:52 PM	11:22 PM	10:52 PM	10:22 PM	9:52 PM	9:22 PM	8:52 PM	8:22 PM	7:52 PM	Foothill Student Housing: Hearst Avenue	Z:
1:53 AM	1:23 AM	12:53 AM	12:23 AM	11:53 PM	11:23 PM	10:53 PM	10:23 PM	9:53 PM	9:23 PM	8:53 PM	8:23 PM	7:53 PM	Highland Place @ Ridge Road	Night Safety - North Side Line
1:55 AM	1:25 AM	12:55 AM	12:25 AM	11:55 PM	11:25 PM	10:55 PM	10:25 PM	9:55 PM	9:25 PM	8:55 PM	8:25 PM	7:55 PM	Evans Hall	afety
1:55 AM 1:56 AM	1:26 AM	12:56 AM	12:26 AM	11:56 PM	11:26 PM	10:56 PM	10:26 PM	9:56 PM	9:26 PM	8:56 PM	8:26 PM	7:56 PM	East Gate Gayley Road @ University	N- N
	1:27 AM	12:57 AM	12:27 AM	11:57 PM	11:27 PM	10:57 PM	10:27 PM	9:57 PM	9:27 PM	8:57 PM	8:27 PM	7:57 PM	Gayley Road @ Stadium Rimway	orth S
1:57 AM 1:58 AM 1:59 AM	1:28 AM	12:58 AM	12:28 AM	11:58 PM	11:28 PM	10:58 PM	10:28 PM	9:58 PM	9:28 PM	8:58 PM	8:28 PM	7:58 PM	Haas School of Business: Piedmont	ide I
1:59 AM		12:59 AM	12:29 AM	11:59 PM	11:29 PM	10:59 PM	10:29 PM	9:59 PM	9:29 PM	8:59 PM	8:29 PM		1	
2:01 AM	1:31 AM	1:01 AM	12:31 AM	12:01 AM	11:31 PM	11:01 PM	10:31 PM	10:01 PM	9:31 PM	9:01 PM	8:31 PM	8:01 PM	Piedmont Avenue @ Channing Way	Weel
	1:33 AM	1:03 AM	12:33 AM	12:03 AM	11:33 PM	11:03 PM	10:33 PM	10:03 PM	9:33 PM	9:03 PM	8:33 PM	8:03 PM	Clark Kerr Campus @ Horseshoe	(Weeknights) - N
1 2:05 AM	1:35 AM	1:05 AM	12:35 AM	12:05 AM	11:35 PM	11:05 PM	10:35 PM	10:05 PM	9:35 PM	9:05 PM	8:35 PM	8:05 PM	Unit-2: College @ Haste	- (S
2:03 AM 2:05 AM 2:07 AM 2:08 AM	1:37 AM	1:07 AM	12:37 AM	12:07 AM	11:37 PM	11:07 PM	10:37 PM	10:05 PM 10:07 PM	9:37 PM	9:07 PM	8:37 PM	8:07 PM	Kroeber Hall; Bancroft @	
2:08 AM	1:38 AM	1:08 AM	12:38 AM	12:08 AM	11:38 PM	11:08 PM	10:38 PM	10:08 PM	9:38 PM	9:08 PM	8:38 PM	8:08 PM	Hearst Memorial Gym: Bancroft @ Bowditch	
2:09 AM	1:39 AM	1:09 AM	12:39 AM	12:09 AM	11:39 PM	11:09 PM	10:39 PM	10:09 PM	9:39 PM	9:09 PM	8:39 PM	8:09 PM	ASUC: Bancroft Way @ Telegraph Avenue	
	1:40 AM	1:10 AM	12:40 AM	12:10 AM	11:40 PM	11:10 PM	10:40 PM	10:10 PM	9:40 PM	9:10 PM	8:40 PM	8:10 PM	Rec Sport Facility Bancroft/ Elsworth	
2:10 AM 2:11 AM 2:12 AM	1:41 AM	1:11 AM	12:41 AM	12:11 AM	11:41 PM	11:11 PM	10:41 PM	10:11 PM	9:41 PM	9:11 PM	8:41 PM	8:11 PM	Bancroft @	
2:12 AM	1:42 AM	1:12 AM	12:42 AM	12:12 AM	11:42 PM	11:12 PM	10:42 PM	10:12 PM	9:42 PM	9:12 PM	8:42 PM	8:12 PM	Shattuck @ Kittredge	
2:13 AM	1:43 AM	1:13 AM	12:43 AM	12:13 AM	11:43 PM	11:13 PM	10:43 PM	10:13 PM	9:43 PM	9:13 PM	8:43 PM	8:13 PM	Downtown Berkeley Bart Station Kala Bagai @ Addison	

	Do				er vn											ioi	า	Weekends	
3:00am	2:30am	2:00am	1:30am	1:00am	12:30am	12:00am	11:30pm	11:00pm	10:30pm	10:00pm	9:30pm	9:00pm	8:30pm	8:00pm	7:30pm	7:00pm	6:30pm	Moffitt Library Memorial Glade	
3:01am	2:31am	2:01am	1:31am	1:01am		12:01am	11:31pm		10:31pm	10:01pm	9:31pm	9:01pm	8:31pm	8:01pm	7:31pm	7:01pm	6:31pm	Life Science Addition: West Circle	
3:02am	2:32am	2:02am	1:32am	1:02am	12:31am 12:32am 12:37am 12:38am 12:39am		11:31pm 11:32pm 11:37pm 11:38pm 11:39pm 11:40pm 11:41pm 11:42pm	11:01pm 11:02pm 11:07pm 11:08pm 11:09pm 11:10pm	10:32pm	10:02pm	9:32pm	9:02pm	8:32pm	8:02pm	7:32pm	7:02pm	6:32pm	West Crescent	
3:07am	2:37am	2:07am	1:37am	1:07am	12:37am	12:02am 12:07am 12:08am 12:09am 12:10am	11:37pm	11:07pm	10:32pm 10:37pm 10:38pm 10:39pm 10:40pm 10:41pm 10:42pm 10:43pm 10:44pm 10:45pm 10:4	10:07pm 10:08pm 10:09pm 10:10pm	9:37pm	9:07pm	8:37pm	8:07pm	7:37pm	7:07pm	6:37pm	Shattuck Avenue & Allston Way	
3:08am	2:38am	2:08am	1:38am	1:08am	12:38am	12:08am	11:38pm	11:08pm	10:38pm	10:08pm	9:38am	9:08pm	8:38pm	8:08pm	7:38pm	7:08pm	m	Shattuck @ Kittredge	7
3:09am	2:39am	2:09am	1:39am	1:09am	12:39am 1	12:09am 1	11:39pm 1	11:09pm 1	10:39pm 1	10:09pm 1	9:39pm	9:09pm	8:39pm	8:09pm	7:39pm	7:09pm	6:39pm	Shattuck @ Durant	light
3:10am	2:40am :	2:10am :	1:40am	1:10am	12:40am 1		11:40pm 1	11:10pm 1	10:40pm 1		9:40pm !	9:10pm !	8:40pm 8	8:10pm 1	7:40pm	7:10pm -	m	Dwight @ Fulton	light Safety - South Side Line
3:11am 3	2:41am 2	2:11am 2	1:41am	1:11am ′	12:41am 1	12:11am 1	1:41pm 1	11:11pm 11:12pm	0:41pm 1	10:11pm 1	9:41pm (9:11pm (8:41pm 8	8:11pm 8	7:41pm 7	7:11pm 7	6:41pm 6	Ellsworth Structure: Channing Way Side	ety -
3:12am 3	2:42Am 2	2:12am 2	1:42am 1	1:12am 1	2:42am 1	12:12am 1	1:42pm 1	1:12pm 1	0:42pm 1	10:12pm 1	9:42pm 9	9:12pm 9	8:42pm 8	8:12pm 8	7:42pm 7	7:12pm 7	6:42pm 6	Unit 3: Channing @ Telegraph	Sou
3:13am 3	2:43am 2	2:13am 2	1:43am 1	1:13am 1	12:42am 12:43am 12:44am 12:45am	12:13am 1;	11:43pm 11:44pm 11:45pm	11:13pm 11:14pm 11:15pm	0:43pm 10	10:13pm 10	9:43pm 9	9:13pm 9	8:43pm 8	8:13pm 8	7:43pm 7	7:13pm 7	6:43pm 6	Channing Way @ Bowditch	Ith S
3:14am 3	2:44am 2	2:14am 2	1:44am 1	1:14am 1	2:44am 12	12:14am 12:15am	1:44pm 11	1:14pm 11	0:44pm 10	10:14pm 10:15pm	9:44pm 9	9:14pm 9	8:44pm 8	8:14pm 8	7:44pm 7	7:14pm 7	6:44pm 6	Unit 1: Channing @ College	ide
3:15am 3:1	2:45am 2	2:15am 2:1	1:45am 1	1:15am 1	2:45am 12:	2:15am 12:	1:45pm 11:4	1:15pm 11:	0:45pm 10	0:15pm 10:	9:45pm 9	9:15pm 9	8:45pm 8	8:15pm 8:1	7:45pm 7	7:15pm 7	6:45pm 6	Unit 2: College Avenue @ Haste Street Southbound	Line
6am	2:46am 2	6am	1:46am 1	1:16am 1	46am	16am	1:46pm 11			0:16pm 10:17pm	9:46pm 9	9:16pm 9	8:46pm 8	6pm	7:46pm 7	7:16pm 7	þm	Warring @ Piedmont Crescent	(We
3:17am 3:	2:47am 2:	2:17am 2:	1:47am 1:	1:17am 1:	2:47am 12	12:17am 12:18am 12:19am 12:20am 12:21am 12:22am	:47pm 11	:17pm 11):47pm 10		9:47pm 9:	9:17pm 9:	8:47pm 8:	8:17pm 8:	7:47pm 7:	7:17pm 7:	6:47pm 6:	Clark Kerr Campus: Warring @ Horseshoe	Weekend Evenings) - S
3:18am 3:	2:48am 2:	2:18am 2:	1:48am 1:	1:18am 1:	::48am 12	::18am 12	:48pm 11	:18pm 11):48pm 10	10:18pm 10	9:48pm 9:	9:18pm 9:	8:48pm 8:	8:18pm 8:	7:48pm 7:	7:18pm 7:	3pm	Warring @ Channing Way	nd E
3:19am 3:	2:49am 2:	2:19am 2:	1:49am 1:	1:19am 1:	:49am 12	:19am 12	:49pm 11	:19pm 11	:49pm, 10	10:19pm 10:20pm 10:21pm 10:22pm 10:23pm	9:49pm 9:	9:19pm 9:	8:49pm 8:	8:19pm 8:	7:49pm 7:	7:19pm 7:	6:49pm 6:	Warring Street @ Bancroft Steps I-House:	veni
3:20am 3:	2:50am 2:	2:20am 2::	1:50am 1:	1:20am 1::	:50am 12:	20am 12:	50pm 11:	20pm 11:	:50pm 10:	:20pm 10:	9:50pm 9:	9:20pm 9:	8:50pm 8:	8:20pm 8:	7:50pm 7:	7:20pm 7:	6:50pm 6:	Piedmont & Bancroft Way Haas School of	ngs)
3:21am 3:	2:51am 2:	2:21am 2:	1:51am 1:	1:21am 1:	.51am 12:	21am 12:	51pm 11:	21pm 11:	.51pm 10:	:21pm 10:	9:51pm 9:	9:21pm 9:	8:51pm 8:	8:21pm 8:	7:51pm 7:	7:21pm 7:2	:51pm 6:	Business: Piedmont Ave Northbound Bowles Hall	S
3:22am 3:	2:52am 2:	2:22am 2:	1:52am 1:	1:22am 1:	52am 12:	22am 12:	52pm 11:	22pm 11:	.52pm 10:	:22pm 10:	9:52pm 9:	9:22pm 9:	8:52pm 8:	8:22pm 8:2	7:52pm 7:	7:22pm 7:2	6:52pm 6:	(Stadium Rim Way/ Piedmont) Greek Theater: Gayley	
3:23am 3:2	2:53am 2:5	2:23am 2:2	1:53am 1:	1:23am 1:2	12:47am 12:48am 12:49am 12:50am 12:51am 12:52am 12:53am 12:55am 12:56am	12:23am 12:	46pm 11:47pm 11:48pm 11:49pm 11:50pm 11:51pm 11:52pm 11:53pm 11:55pm 11:56pm	6pm 11:17pm 11:18pm 11:19pm 11:20pm 11:21pm 11:22pm 11:23pm 11:25pm 11:26pm	.6pm 10:47pm 10:48pm 10:49pm 10:50pm 10:51pm 10:52pm 10:53pm 10:55pm 10:56pm	23pm 10:	9:53pm 9:6	9:23pm 9:2	8:53pm 8:5	8:23pm 8:2	7:53pm 7:5	7:23pm 7:2	6:53pm 6:5	Road @ University Drive Foothill Student	
3:25am 3:2	2:55am 2:5	2:25am 2:2	1:55am 1:5	1:25am 1:2	55am 12:	12:25am 12:26am	55pm 11:	25pm 11:.	55pm 10:	10:25pm 10:	9:55pm 9:5	9:25pm 9:2	8:55pm 8:5	8:25pm 8:2	7:55pm 7:5	7:25pm 7:2	6:55pm 6:5	Housing: Hearst Avenue Side	
3:26am 3:2	2:56am 2:5	2:26am 2:2	1:56am 1:5	1:26am 1:2	56am 12:	26am 12:	56pm 11:			10:26pm 10:	9:56pm 9:5	9:26pm 9:2	8:56pm 8:5	8:26pm 8:2	7:56pm 7:5	7:26pm 7:2	6:56pm 6:5	Highland Place @ Ridge Road	
3:28am	2:58am	2:28am	1:58am	1:28am	12:58am	12:28am	11:58pm	11:28pm	10:58pm	10:28pm	9:58pm	9:28pm	8:58pm	8:28pm	7:58pm	7:28pm	6:58pm	Evans Hall	

,	Do								e fi BA				ior	1	Weekdays	
2:30am	2:00am	1:30am	1:00am	12:30am	12:00am	11:30pm	11:00pm	10:30pm	10:00pm	9:30pm	9:00pm	8:30pm	8:00pm	7:30pm	Moffitt Library Memorial Glade	
2:31am	2:01am	1:31am	1:01am	12:31am	12:01am	11:31pm	11:01pm	10:31pm	10:01pm	9:31pm	9:01pm	8:31pm	8:01pm	7:31pm	Life Science Addition: West Circle	
2:32am	2:02am	1:32am	1:02am	12:31am 12:32am 12:37am	2:00am 12:01am 12:02am 12:07am	11:31pm 11:32pm	:00pm 11:01pm 11:02pm 11:07pm	0:30pm 10:31pm 10:32pm 10:37pm	0:00pm 10:01pm 10:02pm 10:07pm	9:32pm	9:02pm	8:32pm	8:02pm	7:32pm	West Crescent	
2:37am	2:07am	1:37am	1:07am	12:37am	12:07am	11:37pm	11:07pm	10:37pm	10:07pm	9:37pm	9:07pm	8:37pm	8:07pm	7:37pm	Shattuck Avenue & Allston Way	
2:38am	2:08am	1:38am	1:08am	12:38am	12:08am	11:38pm	11:08pm	10:38pm	10:08pm	9:38am	9:08pm	8:38pm	8:08pm	7:38pm	Shattuck @ Kittredge	
2:39am	2:09am	1:39am	1:09am	12:39am	12:09am	11:39pm	11:09pm	10:39pm	10:09pm	9:39pm	9:09pm	8:39pm	8:09pm	7:39pm	Shattuck @ Durant	
2:40am	2:10am	1:40am	1:10am	12:39am 12:40am 12:41am	12:09am 12:10am 12:11am	11:39pm 11:40pm 11:41pm	11:09pm 11:10pm 11:11pm	10:39pm 10:40pm 10:41pm	10:09pm 10:10pm 10:11pm	9:40pm	9:10pm	8:40pm	8:10pm	7:40pm	Dwight @ Fulton	Nig
2:41am	2:11am	1:41am	1:11am	12:41am		11:41pm		10:41pm	10:11pm	9:41pm	9:11pm	8:41pm	8:11pm	7:41pm	Ellsworth Structure: Channing Way Side	ht Sa
2:42Am	2:12am	1:42am	1:12am	12:42am 12:43am	12:12am 12:13am	11:42pm 11:43pm	11:12pm 11:13pm	10:42pm 10:43pm	10:12pm 10:13pm	9:42pm	9:12pm	8:42pm	8:12pm	7:42pm	Unit 3: Channing @ Telegraph	afety
2:43am	2:13am	1:43am	1:13am	12:43am	12:13am	11:43pm	11:13pm	10:43pm	10:13pm	9:43pm	9:13pm	8:43pm	8:13pm	7:43pm	Channing Way @ Bowditch	/ - Sc
2:44am	2:14am	1:44am	1:14am	12:44am	12:14am	11:44pm	11:14pm	10:44pm	10:14pm	9:44pm	9:14pm	8:44pm	8:14pm	7:44pm	Unit 1: Channing @ College	ight Safety - South Side
2:45am	2:15am	1:45am	1:15am	12:45am	12:15am	11:45pm	11:15pm	10:45pm	10:15pm	9:45pm	9:15pm	8:45pm	8:15pm	7:45pm	Unit 2: College Avenue @ Haste Street Southbound	Side I
2:46am	2:16am	1:46am	1:16am	12:46am	12:16am	11:46pm	11:16pm	10:46pm	10:16pm	9:46pm	9:16pm	8:46pm	8:16pm	7:46pm	Warring @ Piedmont Crescent	_ine
2:47am	2:17am	1:47am	1:17am	12:47am		11:47pm 11:48pm	11:17pm 11:18pm	10:46pm 10:47pm 10:48pm 10:49pm	10:17pm	9:47pm	9:17pm	8:47pm	8:17pm	7:47pm	Clark Kerr Campus: Warring @ Horseshoe	(We
2:48am	2:18am	1:48am	1:18am	12:47am 12:48am	12:17am 12:18am 12:19am	11:48pm		10:48pm	10:17pm 10:18pm 10:19pm	9:48pm	9:18pm	8:48pm	8:18pm	7:48pm	Warring @ Channing Way	ekni
2:49am	2:19am	1:49am	1:19am	12:49am	12:19am	11:49pm	11:19pm	10:49pm,	10:19pm	9:49pm	9:19pm	8:49pm	8:19pm	7:49pm	Warring Street @ Bancroft Steps	Weeknights) - S
2:50am	2:20am	1:50am	1:20am	12:50am	12:20am	11:50pm	11:20pm	10:50pm	10:20pm	9:50pm	9:20pm	8:50pm	8:20pm	7:50pm	I-House: Piedmont & Bancroft Way) - S
2:51am	2:21am	1:51am	1:21am	12:51am	12:21am	11:51pm	11:21pm	10:51pm	10:21pm	9:51pm	9:21pm	8:51pm	8:21pm	7:51pm	Haas School of Business: Piedmont Ave Northbound	
2:52am	2:22am	1:52am	1:22am		12:22am	11:51pm 11:52pm 11:53pm 11:55pm	11:22pm	10:52pm	10:21pm 10:22pm 10:23pm 10:25pm 10:26pm 10:28pm	9:52pm	9:22pm	8:52pm	8:22pm	7:52pm	Bowles Hall (Stadium Rim Way/ Piedmont)	
2:53am	2:23am	1:53am	1:23am	12:52am 12:53am 12:55am	12:22am 12:23am 12:25am	11:53pm	11:22pm 11:23pm 11:25pm	10:52pm 10:53pm 10:55pm	10:23pm	9:53pm	9:23pm	8:53pm	8:23pm	7:53pm	Greek Theater: Gayley Road @ University Drive	
2:55am	2:25am	1:55am	1:25am			11:55pm	11:25pm	10:55pm	10:25pm	9:55pm	9:25pm	8:55pm	8:25pm	7:55pm	Foothill Student Housing: Hearst Avenue Side	
2:56am	2:26am	1:56am	1:26am	12:56am 12:58am	12:26am 12:28am	11:56pm 11:58pm	11:26pm 11:28pm	10:56pm 10:58pm	10:26pm	9:56pm	9:26pm	8:56pm	8:26pm	7:56pm	Highland Place @ Ridge Road	
2:58am	2:28am	1:58am	1:28am	12:58am	12:28am	11:58pm	11:28pm	10:58pm	10:28pm	9:58pm	9:28pm	8:58pm	8:28pm	7:58pm	Evans Hall	



Brown's


Loop 5: Li Ka Shing / Mulford


Li Ka Shing, Mulford Hall

Loop 6: Wellman Courtyard

1.7794.52

NAMANA SANGKARA SANGK





THE LOOP

The LOOP is a golf cart that provides intra-campus rides for eligible faculty, staff, and students with disabilities on a first-come, first-served basis. This service was created to assist persons with mobility disabilities (including temporary disability as a result of injury) and visual impairments. The Loop only operates on the core campus. More information can be found at dac.berkeley.edu/services/mobility-accommodations/loop-golf-cart

Eligibility for the Loop:

- All riders must demonstrate a disability-related need to receive approval to use the Loop. Campus Access Services receives requests for Loop access, verifies the requestor's disability needs based on available documentation, and approves requests as appropriate.
- Students with active cases with the DSP will have Loop access approved based on their currently documented disability status, in consultation with their Disability Specialist. Additional information about DSP's processes can be found at **dsp.berkeley.edu/students**
- Non-DSP students must provide documentation of their disability need(s) including your expected recovery period. You will receive access to the Loop for one (1) semester or through your expected recovery from the injury/condition for which you seek Loop access, whichever is shortest. Access to the Loop can be extended beyond the initial request in consultation with Campus Access Services.
- Staff, Faculty, and visiting researchers/scholars are currently not required to provide disability documentation, however they must certify their need and describe the length of their requested Loop access in detail.
- Guests and visitors to campus should contact their sponsoring department or the department sponsoring the program or event they are visiting to receive campus mobility support. Alternatively, they may contact Campus Access Services at access@berkeley.edu or 510-643-6456 for assistance.

Having trouble using the app to request a ride?

If you're already approved by Loop services and are having trouble with the Loop app, please call 510-219-6981 to contact dispatch for a ride.



ALAMEDA CONTRA-COSTA TRANSIT (AC TRANSIT)

AC TRANSIT

AC Transit is a public transit agency that operates in the East Bay, throughout Alameda and Contra-Costa County, with many routes encircling the UC Berkeley Campus. The Student EasyPass is a student funded program that gives students free unlimited AC Transit access around Berkeley, the East Bay, and San Francisco. Student EasyPass comes loaded onto a personalized Clipper Card; an all-in-one transit card that students can use to access public transit around the campus and greater Bay Area. Funds can be loaded onto the card to access BART, MUNI, and many other Bay Area transit options. Incoming freshman and transfer students can pick up their Clipper Cards at the Cal1 office, usually around the same time they receive their Cal IDs. For AC Transit routes and schedules, visit pt.berkeleyedu/StudentEasypass and actransit.org.

LOADING FUNDS ON YOUR CLIPPER CARD

In-Person:

Load Clipper Card with funds at any BART station using ticket vending machines, or retail locations clippercard.com/ClipperWeb/map.do

Online:

Load funds online at **clippercard.com or the** Clipper Mobile App

App-Store:

Download the clipper card app on google play or apple store to load funds on clipper card.





AC TRANSIT COMMUNICATIONS

System updates, service changes, detours: Twitter, Instagram @ rideact

Service alerts: Twitter @RideACTAlerts

ONBOARDING AND OFFBOARDING AC TRANSIT

Have your Student EasyPass card ready, enter through the front door and tap your card on the fare collector. No fare will be charged. All AC Transit buses can kneel to facilitate boarding, so if you need assistance boarding, ask the operator to kneel the bus. If you have a stroller, cart, or are using a wheelchair/mobility aid, you can request the ramp or passenger lift to help you board.

Offboarding:

Request your stop at least a block ahead by pulling the cord, pressing the button on the pole, or pressing the button above your head (on the green, commuter-style buses). The "Stop Requested" sign will light up. If you are not sure when your stop is coming up, ask the operator to let you know. Leave the bus through the rear doors whenever possible.

REPLACING YOUR CLIPPER CARD

For Lost/Stolen**/Damaged/Defective cards with no funds: Visit the Parking and Transportation office at 1995 University Avenue, Suite #110 with your Cal1 Card. Fill out the Student EasyPass replacement form and pay a \$25 replacement fee. Pick up your new card at the same office and re-register it online at the Clipper Card Website. Please note that the pass on your previous card will be deactivated.

For Lost/Stolen**/Damaged/Defective cards with funds: Call Clipper at 1-877-878-8883 to cancel your card, they will send a new one to Parking and Transportation's office. You can pick it up with a valid Cal1 ID card the \$25 replacement fee.

* If your Clipper Card is lost or stolen, the replacement fee is \$25 unless you provide a police report in which case the fee is waived. Replacement cards can be picked up at Parking and Transportation office.

BUS LINES TO POPULAR DESTINATIONS

Whether it be a local outing in the East Bay or a day trip to discover all that San Francisco has to offer, AC Transit provides a seamless service to get there. Using your Student EasyPass ClipperCard, here are some popular destinations that you can visit for no cost!

BERKELEY MARINA/4TH STREET

Grab a bite or a coffee and discover new shops at Berkeley's very own 4th Street. If nature is more of your scene, take the bus down to Strawberry Creek Park for a picnic or to Cesar E. Chavez Park where you can enjoy views of the sunset by the water.

Lines:

- 51B: Berkeley Marina direction
- 52 (to 4th Street): University Village direction

EMERYVILLE

East Bay's entertainment hub has options for everyone, whether it be shopping, dining, or watching movies!

Lines:

- F: SF direction
- 36: Emeryville direction

SAN FRANCISCO EMBARCADERO

Explore the vibrant city of San Francisco! From the Embarcadero, you can bike along Fisherman's Wharf and Pier 39, grab a bite to eat and enjoy the views of the Bay Bridge and East Bay at the Ferry Building, or ride vintage MUNI streetcars. The F Transbay Line will get you into the heart of San Francisco, where you can transfer to MUNI to get to various other San Francisco destinations such as Mission Dolores Park.

Lines:

• F: SF direction

COLLEGE AVENUE/ROCKRIDGE Extending all the way to the edge of Berkeley and

Oakland, College Avenue is a charming street full of cafes, restaurants, shops, and grocery stores that you can visit! It is also convenient to get to SF via BART from the Rockridge Bart Station.

Lines:

- 51B: Rockridge BART direction
- 51A (for stops past Rockridge BART)
- 79: Rockridge Bart direction

DOWNTOWN OAKLAND/JACK LONDON SQUARE

Discover Oakland Chinatown's rich cultural history, enjoy waterfront views at Jack London Square, and skate yearround at the Oakland Ice Center.

Lines:

- 6: Downtown Oakland direction
- 12 (to Jack London Square): Oakland Amtrak at Jack London Square direction
- 18 (to Jack London Square): Lake Merritt BART direction

TEMESCAL

Experience Temescal's bustling dining, music, and art scene! The monthly Oakland First Fridays, filled with food and live perfomances, are also held here.

I ines

• 6: Downtown Oakland direction

LAKE MERRITT

Walk the 3.2 Mile path to admire the rowers, live entertainment, and eclectic architexture, or rent a boat!

Lines:

• 18 (to Jack London Square): Lake Merrit BART







View from the Ferry Building Historic MUNI Streetcar

Lake Merritt, Oakland

El Cerrito Del Norte BART (via Shattuck) Albany and University Village Lawrence Hall of El Cerrito BART (via MLK) (via Shattuck) Science (via Grizzly Peak / Euclid) West Berkeley (via MLK) 52 Berkeley Hills (via Spruce Street) University Village and UC Berkeley AC TRANSIT Campus Perimeter ROUTES Berkeley Amtrak and Berkeley Marina (via AROUND UC University) BERKELEY Rockridge BART (via Clark Kerr Campus) San Francisco (via Emeryville) Rockridge BART Emeryville and West (via College) Oakland BART (via Adeline) Downtown Oakland + Downtown Oakland/ Jack London Square Downtown Oakland (via (via MLK and Downtown Oakland Temescal (via Sacramento and Market) Grand/Lake) (via Shattuck and MLK) Telegraph)

27

Starting August 6, 2023: Line 7 Extension from Downtown Berkeley to Emeryville Amtrak

RICHMOND FIELD STATION (RFS)

Due to the discontinuation of the RFS Line, passengers are asked to take the following AC Transit alternatives from Richmond or El Cerrito BART Stations. Service between UC Berkeley and El Cerrito is provided by Line 79 and Line 52 to 72/M/R (Weekends). Real-time information is available on Transit App, Moovit, or Apple & Google Maps.

TRANSIT DIRECTIONS

FROM BERKELEY:

Take Line 71 from El Cerrito Plaza BART to Carlson/Santa Clara

Walk < 1 mile west, over I-580, along Meade to Robin Drive and Richmond Field Entrance

FROM RICHMOND, CONTRA COSTA COLLEGE, HILLTOP MALL, EL SOBRANTE, RICHMOND BART/AMTRAK:
Take Line 71 to Carlson and Santa Clara and walk 1 mile
West along Meade Ave to Robin Drive, or Line 74 to Marina
Bay Parkway and Jetty Dr., walk 1.3 miles east, along Regatta
Bl. and Meade, to Robin

FROM FERRY TERMINAL:

Line 74 to Marina Bay Pkwy/Regatta Blvd., walk 1.2 miles east along Regatta and Meade, to Robin

TRANSIT OPTIONS IN THE CITY OF RICHMOND

ON DEMAND SHUTTLE:

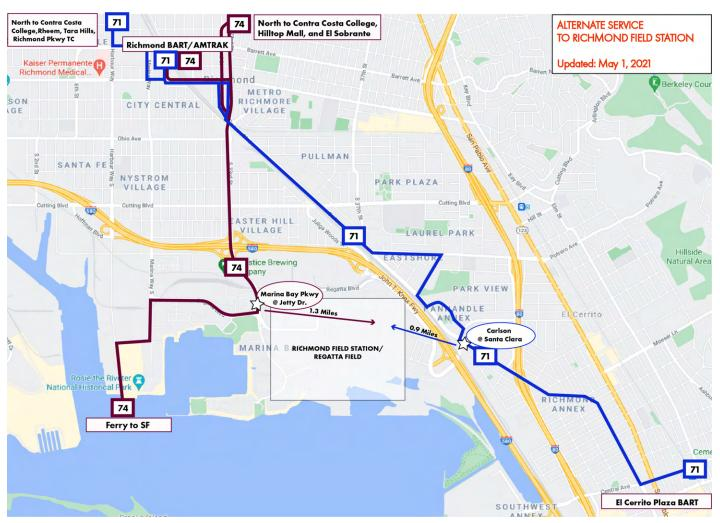
The city of Richmond offers Richmond Moves, the city's first on-demand public shuttle service designed to bridge gaps in public transit infrastructure. For more information, visit **ridewithvia.com/richmondmoves**

BIKESHARE:

The city of Richmond has its own e-bikeshare program, Ride Gotcha. Bikes can be convienently unlocked with Clipper Card or the Ride Gotcha app, used around the city, and dropped off at convienent bike hubs. To learn more, visit ridegotcha.com/locations/richmond/

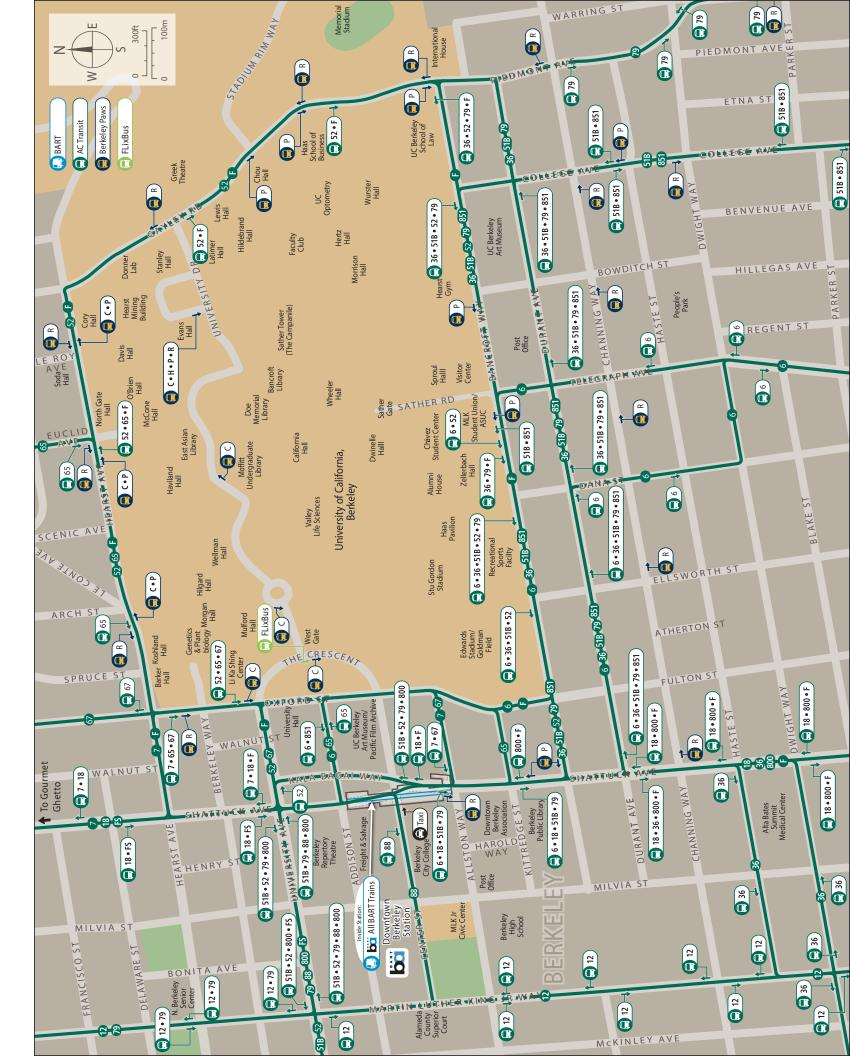
RIDESHARE AND CARPOOL

- Available for Cal affiliates through Berkeley Moves! at cal.rideamigos.com
- More information on the BerkeleyMoves! page



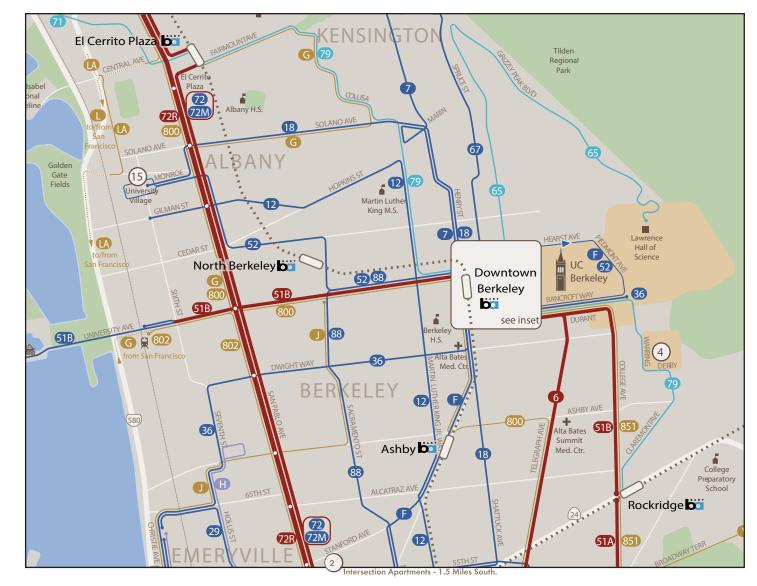
AC TRANSIT BUS LINE SCHEDULE

ROUTE	DESTINATION	SERVICE
<u>6</u>	Downtown Berkeley BART to Downtown Oakland via Telegraph Avenue and Bancroft Way/ Durant Avenue	7 Days a Week
Z	El Cerrito Del Norte BART to Emeryville Amtrak via Downtown Berkeley, Southside/Elmwood (via College), Ashby, and Kensington (Arlington Ave).	7 Days a Week
<u>12</u>	West Berkeley to Downtown Oakland (Jack London Amtrak) via Gilman St., MLK Jr. Way, Temescal, Piedmont, and Grand Lake Districts	7 Days a Week
<u>18</u>	University Village to Downtown Oakland (Lake Merritt) via Solano, Shattuck, and MLK Jr. Way.	7 Days a Week
<u>36</u>	UC Campus to West Oakland BART via Bancroft/Durant & Dwight Avenue, Emeryville Shopping (Public Market, Bay Street, and 40th Street), and Adeline St.	7 Days a Week
<u>51B</u>	Rockridge BART to Berkeley Amtrak via College Avenue, Bancroft/Durant, Downtown Berkeley, and University Avenue	7 Days a Week
<u>52</u>	University Village to UC Campus via Cedar & University. Serves entire UC Perimeter Loop	7 Days a Week
<u>65</u>	Downtown Berkeley to Lawrence Hall of Science via Hearst and Euclid Avenues (serves the North Side of Campus)	Weekdays
<u>67</u>	Downtown Berkeley to Grizzly Peak via Oxford and Spruce	Weekdays
<u>79</u>	El Cerrito Plaza BART to Rockridge BART via Claremond District (Oakland), MLK Jr. Way, Downtown Berkeley BART, Bancroft Way/Durant Avenue, Piedmont Avenue, Serves Southside of Campus and Clark Kerr Campus	7 Days a Week
88	Downtown Berkeley BART to Downtown Oakland (Lake Merritt BART) via Sacramento and Market Streets	7 Days a Week
<u>Transbay F</u>	UC Berkeley to Downtown San Francisco (Transbay Terminal) via Shattuck & Adeline. Serves entire campus loop and Emeryville	7 Days a Week
Transbay FS	North Berkeley to Downtown San Francisco (Transbay Terminal) via Shattuck and University Avenues	Commute Hours AM- to SF PM- to Berkeley
Transbay J	Berkeley (University & Sacramento) to Downtown SF (Transbay Terminal) via Emeryville and South Berkeley	Commute Hours AM- to SF PM- to Berkeley
800	San Francisco to Richmond via Downtown Oakland, Telegraph Avenue, Downtown Berkeley BART, and University/San Pablo	OWL 1am- 5am
<u>851</u>	Fruitvale BART to Downtown Berkeley BART via Alameda, Downtown Oaklnad, Broadway/College Avenues. Serves Bancroft Way/Durant Avenue	OWL 1am- 5am





MAP	HALL	ADDRESS	LINES*
1	Blackwell Hall	2401 Durant Avenue	6, 36, 51B, 52, 79, F
2	Intersection Apartments	3800 San Pablo, Emeryville	36, <i>57</i> , <i>7</i> 2, <i>7</i> 2M, <i>7</i> 2R, F
3	Channing-Bowditch	2535 Channing Way	6, 36, 51B, 79
4	Clark Kerr	2601 Warring Street	51B, 79
5	Foothill	2700 Hearst Avenue	52, F
6	Panoramic Berkeley	2539 Telegraph Ave	6
7	lda L. Jackson	2333 College Avenue	36, 51B, 52, 79
8	Manville	2100 Channing Way	6, 18, 36, 51B, 52, 79, F
9	Maximino Martinez Commons	2520 Channing Way	6, 36, 51B, <i>7</i> 9
10	New Sequoia	2441 Haste Street	6, 36, 51B, <i>7</i> 9
11	Stern	Hearst Avenue & Highland Place	52, F
12	Unit 1 (Cheney, Deutsch, Freeborn, Putnam, Christian, and Slottman)	2650 Durant Avenue	6, 36, 51B, 52, 79
13	Unit 2 (Cunningham, Davidson, Ehrn Griffiths, Towle, and Wada)	nan, 2650 Haste Street	6, 36, 51B, <i>7</i> 9
14	Unit 3 (Ida Sproul, Norton, Priestley Spens-Black, Beverly Cleary)	y, 2400 Durant Avenue	6, 36, 51B, 52, 79, F
15	University Village	1125 Jackson Street (Albany)	18, 52, 72, 72M, G
16	Enclave Apartments	2503 Haste Street	6
*Bus lines	go either right by a housing unit or within t	wa blacks	



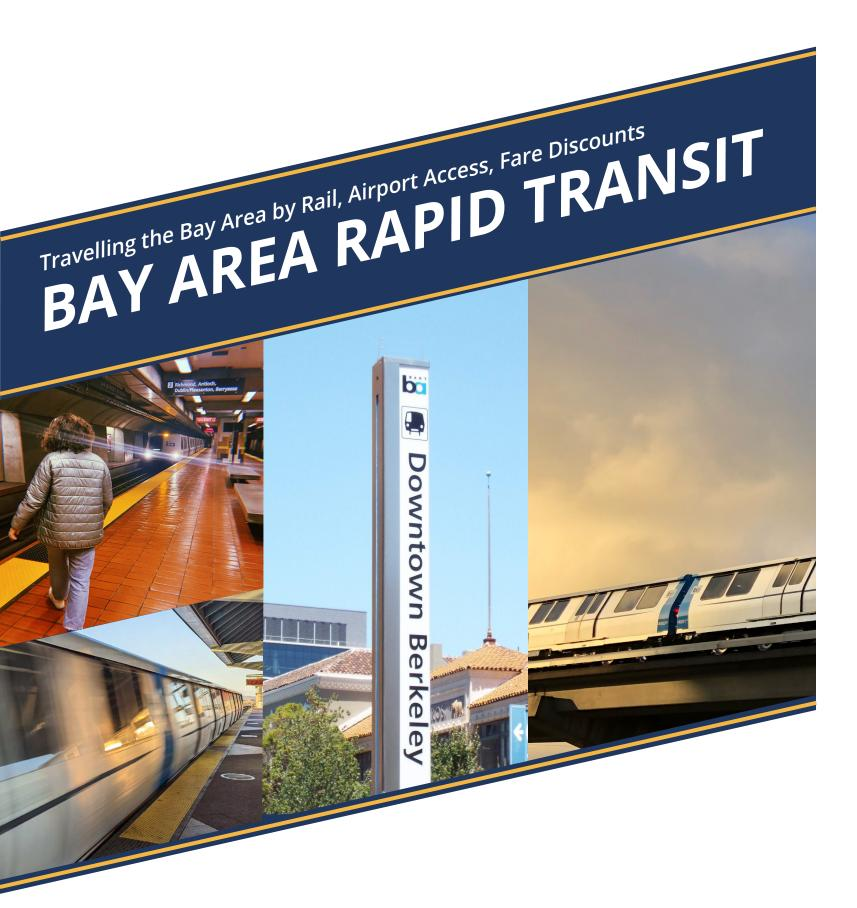




Groceries Near UC Berkeley

Name	Price	EBT	Food Options	Address	AC Transit Options	Bear Transit Options	Hours
99 Cents Only Stores	↔		Produce, seasoning, condiments	1941 San Pablo Ave, Berkeley, CA 94702	51B		8am-9pm
Kathmandu Market & Deli	↔	>	Produce, Asian food	2521 Telegraph Ave, Berkeley, CA 94704	9	<u>ዋ</u> ጸ	10am-12am
Andronico's Community Markets	\$\$	>	Wide variety of produce, dairy, meat, bread, frozen entrees, etc.	1550 Shattuck Ave, Berkeley, CA 94709	6, 7, 52, 51B		6am-11pm
Berkeley Bowl Marketplace	\$\$	>	Produce, bulk foods, prepared foods, baked goods, frozen foods	2020 Oregon St, Berkeley, CA 94703	6, F, 18		9am-7pm
Berkeley Student Food Collective	↔	>	Produce	2440 Bancroft Way #102, Berkeley, CA 94704	6, 52, F, 79, 36, 51B	ማ. ጽ	9am-8pm
Monterey Market	\$\$\$	>	Fresh produce	1550 Hopkins St #2711, Berkeley, CA 94707	12, 52		8am-7pm
Safeway	\$\$	>	Wide variety of produce, dairy, meat, bread, frozen entrees, etc.	1444 Shattuck PI, Berkeley, CA 94709	7, 18, 51B		5am-12am
Saturday Downtown Berkeley Farmers' Market	\$\$\$	>	Fresh produce	1947 Center St, Berkeley, CA 94704	51B, 52, 6	ማ. አ	10am-3pm
Target	\$\$	>	Frozen entrees, some produce, prepared meals	2187 Shattuck Ave, Berkeley, CA 94704	6, 52, 79, 51B, 52	ج, R	8am-10pm
Target	\$\$	>	Wide variety of produce, dairy, meat, bread, frozen entrees, etc.	1414 University Ave, Berkeley, CA 94702	88, 51B, 52		7am-10pm
Trader Joe's	\$\$	>	Produce, baked goods, prepared meals, frozen entrees	1885 University Ave, Berkeley, CA 94703	12, 52, 79, 51B, 88		8am-9pm

Hours	7am-10pm	8am-9pm	8am-9pm	8am-9pm	6am-11pm	9am-7:30pm	24 hours	7am-10pm	8am-10pm	8am-9pm	8am-10pm
Bear Transit Options	Я.	<u>ዋ</u> , ጽ									
AC Transit Options	6, 52, F, 79, 36, 51B	6, 52, 79, 51B, 52	9	12, 72, 72M, 52	18	12	18	52, 18, 72, 72M		72, 72M, 52	72, 72M, 52
Address	2310 Telegraph Ave, Berkeley, CA 94704	2190 Shattuck Ave, Berkeley, CA 94704	3000 Telegraph Ave, Berkeley, CA 94705	1284 San Pablo Ave, Berkeley, CA 94706	1850 Solano Ave, Berkeley, CA 94707	1336 Gilman St, Berkeley, CA 94706	1500 Solano Ave, Albany, CA 94707	1075 Monroe St, Albany, CA 94706	1057 Eastshore Hwy, Albany, CA 94710	1050 Gilman St, Berkeley, CA 94710	1025 Gilman St, Berkeley, CA 94710
Food Options	Frozen entrees, some produce, prepared meals	Frozen entrees, some produce, prepared meals	Wide variety of produce, dairy, meat, bread, frozen entrees, etc.	Produce, seasoning, condiments	Wide variety of produce, dairy, meat, bread, frozen entrees, etc.	Organic produce, bulk food items, and locally sourced meats	Wide variety of produce, dairy, meat, bread, frozen entrees, etc.	Wide variety of produce, dairy, meat, bread, frozen entrees, etc.	Wide variety of produce, dairy, meat, bread, frozen entrees, etc.	Frozen entrees, some produce, prepared meals	Wide variety of produce, dairy, meat, bread, frozen entrees, etc.
EBT	>	>	>		>	>	>	>-			>
Price	\$\$	\$\$	\$\$\$	₩	\$\$	\$\$\$	\$\$	\$\$	\$\$	\$\$	\$ \$ \$
Name	Walgreens	Walgreens	Whole Foods Market	Dollar Tree	Andronico's Community Markets	Berkeley Natural Grocery Company	Safeway	Sprouts Farmers Market	Target Grocery	Walgreens	Whole Foods Market
Label	L	Σ	z	0	۵	Ø	ď	တ	-	ם	>



BAY AREA RAPID TRANSIT (BART)

BART is a rapid transit rail system that serves the Bay Area with 5-line service from Richmond to Fremont, Antioch to San Francisco International Airport (SFO), and Dublin/Pleasanton to Daly City and Millbrae. BART is the premier way of getting around the Bay Area, with fast and reliable service. BART will be expanding its existing service as new stations are added. Up-to-date information can be found at bart.gov and on the Official BART app available on iOS and Android.

BART WATCH

BART Watch is a free safety app that you can use to report suspicious activities. Available in iOS and Android, you can anonymously submit text and image reports directly to BART police. The app is available in English, Spanish, and Chinese. You can report crimes such as vandalism, theft, disruptive behavior, or an illegally parked vehicle. In-progress crimes and emergencies should be deferred to 911 or BART Police Department's number (877-679-7000).

ADDING FUNDS TO YOUR STUDENT EASYPASS CLIPPER CARD

- Online at **clippercard.com**
- Automatically by setting up Autoload at **clippercard.com**
- Over the phone by calling 877.878.8883
- In person at participating retailers, transit agency ticket machines and ticket offices, Clipper Customer Service Centers, and Clipper Add Value machines (click here for locations)

Additional clipper cards (seperate from Student EasyPass Clipper Cards) cost \$3 and can be purchased at BART stations or can be added to a virtual wallet on iPhone or Android for no cost. For more information visit clippercard.com/ClipperWeb/pay-with-phone

BART COMMUNICATIONS

System updates, service changes, articles, entertainment: Twitter, Instagram, TikTok @SFBART Automated service alerts: Twitter @SFBARTalert.

Contests, discounts, and a calendar of events in the Bay Area easily accessed by BART: bartable.bart.gov



BART SYSTEM MAP

BART System Map Monday to Saturday Until Evening North Concord/ Pittsburg/ Pittsburg Martinez@ Bay Point@ Center@ Antioch O @@Richmond **©**El Cerrito del Norte Pleasant Hill/Contra Costa Centre @ © El Cerrito Plaza Walnut Creeko **Sunday and Evenings** ONorth Berkele North Concord/ Pittsburg/ Pittsburg Martinez Ray Point Center Downtown Berkeley Orinda o **O** Ashby Rockridge @ **EAST BAY** MacArthur @ TIMED TRANSFER (S 9th St/Oakland TIMED TRAN West **©**Oakland 2th St/Oakland City Center **SAN FRANCISCO OAKLAND** ®Embarcadero. Lake Merritt@ Montgomery St. Fruitvale 🖸 ®Civic Center/UN Plaza Coliseum ® 0 16th St Missic Bay Fair Castro West Dublin/ Dublin/ **Pleasanton** © Oakland International **®Balboa Park** Airport (OAK) South Hayward@ ODaly City South San Francisco San Francisco International Airport (SFO) Warm Springs/South Fremont@ -Milpitas@0 **@**@Millbrae 💾 Berryessa/North San José o Antioch-SFO+Millbrae Line Dublin/Pleasanton-Daly City Line Berryessa/North San José-Richmond Line **PENINSULA** 28th St/Little Portugal Berryessa/North San José-Daly City Line Richmond-Millbrae+SFO Line **SAN JOSE** Santa Clara Transfer Station Rail Transfer Station Diridor BART Parking For real-time information, visit www.bart.gov

Real-time BART departure times can be found on Google Maps, Transit App, and Moover. Note that BART has 3-line service on Sunday and Evenings (see inset map). Map from bart.gov/system-map

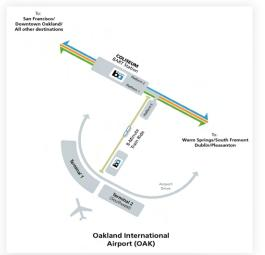
BART DIRECTIONS TO OAKLAND INTL. AIRPORT

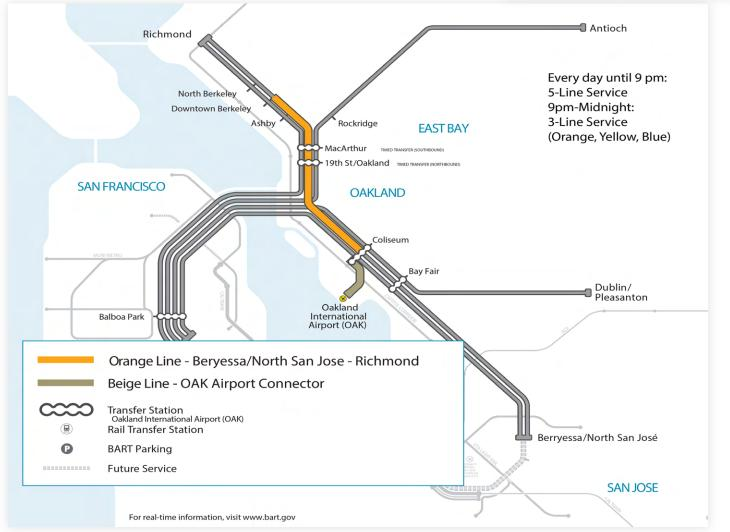
Oakland International Airport (OAK) is a smaller airport with easier TSA experiences that is great for a variety of domestic flights as well as some international flight options. Many UC Berkeley students chose this airport for its close location and easy accessibility via BART.

PUBLIC TRANSIT DIRECTIONS TO OAK

- 1. Arrive at Downtown Berkeley BART (walk, AC Transit, or Bear Transit)
- 2. Take the Berryessa/North San Jose (orange) line to Coliseum BART. The orange line runs at 15 minute frequences and the trip from Downtown Berkeley BART to Coliseum BART is approximately 25 minutes.
- 3. From Coliseum BART, go up the escalator by following the signs for the Airport Connector. The airport connector automated train arrives every 6 minutes, and takes 8 minutes from Coliseum BART to Oakland Airport Terminals.
- 4. Depart the train at its final stop and walk to your terminal

SERVICE HOURS & FREQUENCY								
Weekdays	5 am – 11 pm: Every 6 minutes	11 pm – Midnight: Every 20 minutes						
Saturdays	6 am – 11 pm: Every 6 minutes	11 pm – Midnight: Every 20 minutes						
Sundays	8 am – 11 pm: Every 6 minutes	11 pm – Midnight: Every 20 minutes						





BART DIRECTIONS TO SAN FRANCISCO INTL. AIRPORT

Terminal 2

G Gates

G Gates

C Gates

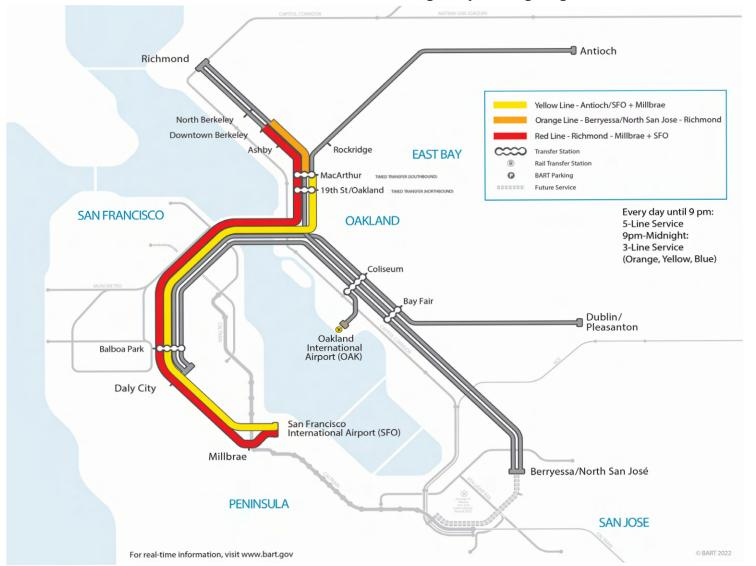
San Francisco International Airport (SFO) is a large international airport in the Bay Area near San Bruno and Millbrae with an extensive variety of flights to Europe and Asia. Although located further than OAK, accessibility is very easy via BART. The BART trip between SFO and Downtown Berkeley BART is approx. 1 hour.

PUBLIC TRANSIT DIRECTIONS TO SFO

 Arrive at Downtown Berkeley BART (walk, AC Transit, or Bear Transit)

Take the Berryessa/North San Jose (orange) line or the SFO + Milbrae (red) line

- 2. If you take the orange line, you will need to transfer to the Antioch/SFO (yellow) line at MacArthur Station
- Once you arrive at SFO, walk through the gates to the terminal and follow the signs to your assigned gate



CLIPPER START PROGRAM

Launched in 2020, the Clipper Start Program is a pilot fare discount program providing eligible single riders fare discounts on a variety of San Francisco Bay Area Transit Agencies.

PARTICIPANTS CAN RECIEVE

- 50% discount on Caltrain, MUNI, Golden Gate Transit and Ferry, San Francisco Bay Ferry
- 20% discount on BART

Other agencies may be discounted. For more information, check **clipperstartcard.com**

ELIGIBILITY

In order to qualify for this program, you must:

- Be a resident of the San Francisco Bay Area
- Be 19-64 years old
- Not have an RTC Clipper Card for people with disabilities
- Have a household income of 200% of the federal poverty level or less

HOW TO APPLY

- Go to clipperstartcard.com/s/application to create your profile and start your application today
- Provide proof of identity and proof of income
- Get approved for the program
- Receive a personalized Clipper card in the mail to get your discounts
- You can now ride at a discount!

HOW TO ADD FUNDS TO YOUR PERSONALIZED DISCOUNTED CLIPPER CARD

You can add value:

- Online at **clippercard.com**
- Automatically by setting up Autoload at clippercard.com
- Over the phone by calling 877.878.8883
- In person at participating retailers, transit agency ticket machines and ticket offices, Clipper Customer Service Centers, and Clipper Add Value machines (click here for locations)











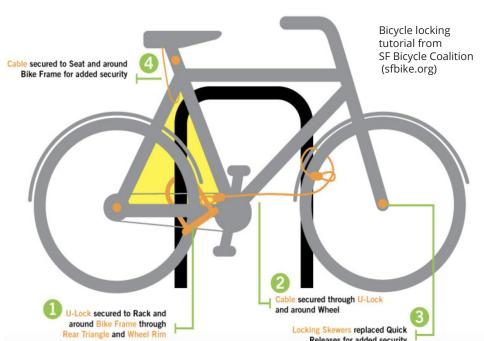


BIKING ON CAMPUS

BICYCLE PARKING

Bicycle racks and secure bike parking lockers are located throughout campus for student, faculty, and staff use. For more information on bicycle parking including the campus bike map and the City of Berkeley biking map, see pt.berkeley.edu/bikes.

Secure bike parking lockers are meant to provide secure parking for bicycle commuters (not overnight storage). Bicycles left for long periods of time may be impounded and sharing of access codes is not allowed. Secure bike lockers can be accessed with a personal code and are monitored by parking enforcement and parking attendants during normal buisness hours. In order to use either of the three main secure bike parking locations, you must apply by filling out a simple application. Upon approval of your application, you will receive your personal access code by email. Access codes are valid for one year and can be renewed yearly. For more information on secure bike lockers and to apply for program access, visit **pt.berkeley.edu/SecureBikeCages.**



BICYCLE SAFETY

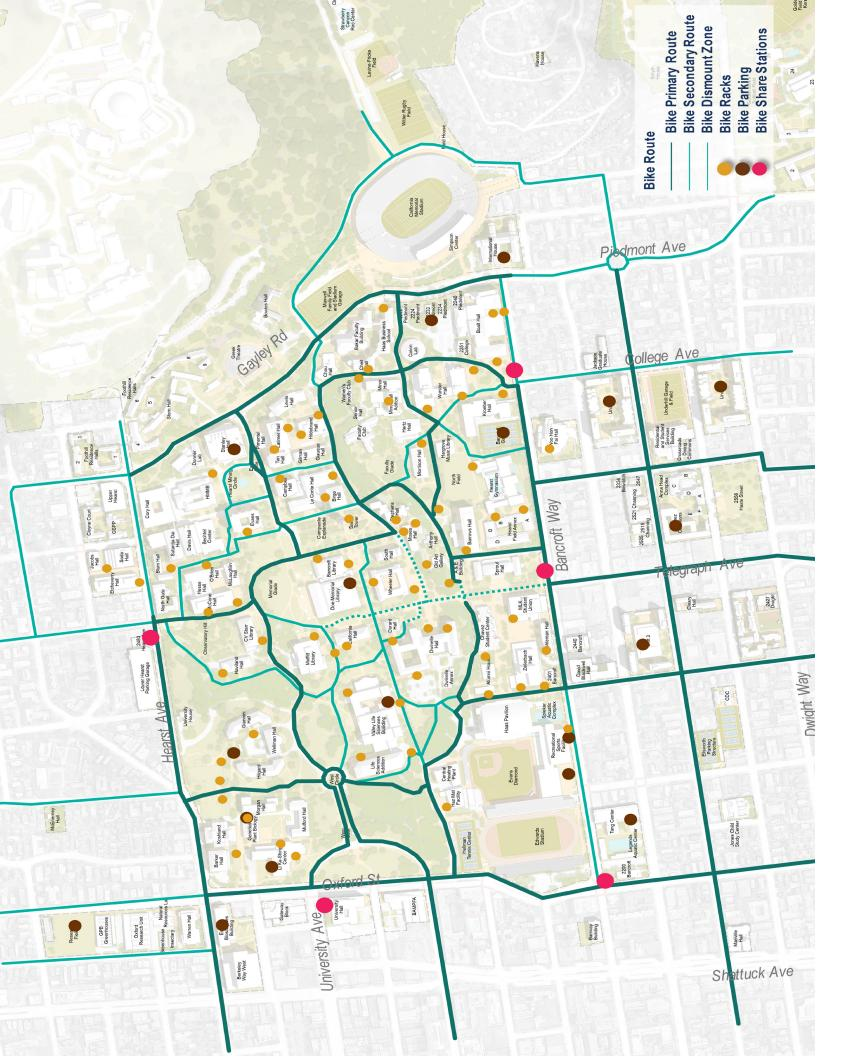
Cyclists are encouraged to invest in high quality locks to prevent theft of bicycles. UC Berkeley cyclists are also encouraged to register bicycles with UCPD - doing so will also allow you to obtain a license in the form of a sticker for your bicycle to use certain secure bicycle parking areas. UCPD offers bike licensing services for free. To register bring your bicycle to 1 Sproul Hall between 6pm to 9pm, Monday through Friday.

BICYCAL

BicyCAL is a cooperatively student run bicycle maintenance shop on the Berkeley campus that is run by students. Students can get free hands-on bicycle repair! L ocated at MLK Student Union between Cal 1 Card Office and the ASUC Art Studio. For more information, visit **bicycal.berkeley.edu**

BIKES ON TRANSIT

If you are riding AC Transit or Bear Transit, both systems offer bike racks on the front of the vehicle. If you are transporting bikes on buses, inform the driver first. To load bikes on buses, squeeze and pull up on the rack handle to release it. lower the rack until it clicks into place. Lift your bike onto the rack, fitting the wheels into their respective slots. Pull out and raise the support arm over the top of the front tire as high up as possible. For more information and a video tutorial on loading bikes on buses, visit actransit.org/bikes-buses. Bikes can also be brought on BART. For BART bike policies, bike storage, and bicycle commuting tips, visit bart.gov/guide/bikes.



DISMOUNT ZONES AND MOTORIZED VEHICLES

DISMOUNT ZONES

Bicyclists are required by UCPD to walk their bike during the day from 8am-6pm, Mon-Fri, on Upper Sproul Plaza, Dwinelle Plaza and Sather Road. During the day, these areas have dense pedestrian activity and special events.

MOTORIZED VEHICLES

California Vehicle Code (CVC) 407.5(a) defines a motorized scooter as any two-wheeled device that has handlebars, has a floorboard that is designed to be stood upon when riding, and is powered by an electric motor. California Vehicle Code (CVC) 21235 mandates that all scooter riders in California must wear a properly fitted bicycle helmet, have a valid driver's license, ride on the road and remain off sidewalks, and may not park scooters on a sidewalk in a position that blocks pedestrian paths.

PERSONAL ELECTRIC SCOOTERS

Personal scooters, skateboards, and hoverboards are allowed, but owners are responsible for securing their vehicles. For more information, visit pt.berkeley.edu/mobility

SKATEBOARDS

Many students bring their own electric/non-electric boards. Students are not permitted to skate on dismount zones on campus.

MOPEDS

Free parking on permiter of campus.



MICROMOBILITY: BIKESHARE

BAYWHEELS

Lyft.com/bikes/bay-wheels

With over 3,000 bikes in 250+ stations, BayWheels is the regional Bike Share System for the Bay Area. BayWheels bikes are available in Berkeley, Oakland, Emeryville, San Francisco and San Jose, with both manual and e-bike options.

RIDING WITH BAYWHEELS IS SIMPLE:

- Download the Lyft app and sign up
- Find a BayWheels station and unlock a bike. When you are done with your ride, return it to a station. Insert the front wheel into the lock. When the lock is green, your ride will end.

BAYWHEELS MEMBERSHIP

- Students are eligible for a month-to-month program for \$13 a month with no annual commitment. First month is free with code GOBEARS
- Memberships allow for unlimited 45-minute journeys.
- Baywheels bikes can be unlocked with your EasyPass Clipper Card by registering it with the BayWheels site or Lyft App. Doing so will never deduct from your Clipper cash value, serving only as your access key.

BIKESHARE FOR ALL

- EOP Students BikeShare for All Memberships available through their EOP Counselors.
- Qualified EOP Students (Dream and Pell Grant eligible) can obtain a free BikeShare for All through their counselor at the EOP office, at 119 Cesar Chavez Center.
- Memberships are free for the first year. After the first year, users can continue their memberships for \$5 per month.



MICROMOBILITY: SCOOTERSHARE

SCOOTERSHARE IN BERKELEY

Electric scootershare is the newest, most fun way to get around Berkeley! Veoride, Spin, and Link provide electric motorized devices that can be unlocked via mobile applications. Each company provides standing and seated scooters, as well as e-bikes, and provides discount programs for low income riders, in-app promotions, and daily passes. Check the scootershare websites for more information on program specifics.

HOW TO RIDE

- Download a Veoride or Link app to find and unlock the scooter closest to you
- It costs \$1.00 to unlock the device and \$0.36-\$0.39 to per minute to ride

PARKING

- Once you have finished using the device you can lock it to any public bike rack. Scooters must be parked upright with the kickstand down and must not not impede pedestrian access on sidewalks, block car traffic, or be on private property.
- Scootershare apps may have incentivized parking zones, which can provide discounts for parking in specific locations.

GUIDLINES TO FOLLOW

- Must be 16 or older to ride the device
- Helmet required if under 18 years of age
- Devices can only be operated on roadways with speed limits of 35 mph or less
- No riding the device on a roadway, bikeway, pathway, etc. at a speed excess of 15 mph
- No riding on sidewalks
- You may not operate the device under the influence of alcohol or drugs
- When using the device during darkness, your device must be properly equipped for visibility

USE ON UC BERKELEY CAMPUS

- Commercial scootershare programs are banned on campus. Stakeholders of the Campus Micromobility Program are working on rolling out scootershare on campus, so check for updates regarding rules and regulations.
- Devices may not be locked to locations blocking the ADA paths, handles along ramps, or anywhere that may pose as a trip hazard





PARKING PERMIT RULES AND COSTS

STUDENT PERMITS

Student parking permits are sold every semester both online and in person

- Parking is only permitted in "S" lots with exceptions
- Parking permits are only availiable to students who live outside of a 2 mile radius from campus
- Students may park in any spot on campus after 5pm
- Parking on campus is not allowed between 2:00am and 5:00am
- Students must renew their permit every semester
- Students are responsible for displaying their valid permit in UC-owned lots and will be ticketed otherwise, failure to display a valid permit or an altered parking permit will result in a \$353 permit misuse citation.

PURCHASE PERMIT ONLINE

pt.berkeley.edu/parking/student-permits/student-permits.

- When you purchase your permit online, you must print a 15-day temporary permit to display until you
 recieve your semester permit, which will be mailed to the local postal address you confirm at the time of
 purchase
- Do not discard your hang-tag, you will affix the sticker to your hang-tag when you renew every semester. There is a \$35 replacement fee for lost or discarded hang-tag.
- If you do not receive your permit within 15 days, you must come to the Parking and Transportation office to report your parking permit lost and pick up a replacement
- P&T will not mail out permits with a postal address that is more than 60 miles away way.
 The permit will be canceled and a prorated refund will be issued once you notify P&T.

BUYING PERMIT AT THE P&T OFFICE

UC Berkeley Parking and Transportation, 1995 University Avenue Suite #110

- Present your UCB Cal ID card and fill out a Parking Permit Application form.
- Vehicle information (make, model, color, license plate #) is required.
- Bring proof (current utility bill, bank statement, or lease/rental agreement) that you
 live outside the designated campus boundarybut no more than 60 miles away "one way".
- Provide proof that you are a registered student by printing out your class schedule

RESIDENCE HALL PERMITS

Residence Hall (RH) permits are only available for purchase by residents of the Residential Halls, Apartments, and Affiliated Properties specified online at **pt.berkeley.edu/RH_Permits.**

- A valid Cal Housing contract for the current academic year is required to be submitted prior to purchasing
- For students not eligible to purchase the RH permit, overnight parking may be available at the Stadium Parking Garage or City of Berkeley garages. P&T does not maintain a list of off-campus parking providers, but a web search for "Berkeley Monthly Parking" will yield results.
- RH permits are assigned to a single parking facility and can not be used at any other parking facility, except on Cal Football game days and during other special events, during which vehicles may be required to temporarily relocate

Student Fall & Spring Permit	Unit Price	City of Berkeley Tax	Total Price
Student Permit (S) Daily	\$10	\$1	\$11
Student Permit (S) Weekly	\$30	\$3	\$33
Student Permit (S) Monthly	\$106	\$10.60	\$116.60
Student Permit (S) Semester	\$423	\$42.30	\$465.30
Residence Hall (Overnight) Yearly	\$1,63	2 \$163.20	\$1,795.20

PARKING PERMITS, CITATIONS, EV CHARGING

STUDENT CARPOOLING

We no longer offer student carpool permits, however, those wishing to carpool can use BerkeleyMoves! to find other Cal commuters to split the cost with. More information about carpooling can be found in the BerkeleyMoves! section. Details about the carpool permit changes are online at

berkeley.edu/CarpoolPermitChanges

MOTORCYCLE

UC employees or students with motorcycles and/or convertibles can park in Motorcycle designated areas.

- Motorcycle permits are not valid in car spaces, designated reserved spaces, red zones, or unmarked spaces
- Convertibles must purchase the appropriate validation stickers and a master sticker with validator must be adhered to the driver side rear bumper

WHERE TO PARK

For a comprehensive guide to campus parking, the campus parking map shows all designations of parking lots and campus facilities and their permit requirements. The campus parking map can be found on **pt.berkeley.edu/maps**

LOST, STOLEN OR FORGOTTEN PERMIT

If you have lost, stolen or forgotten to bring your parking permit, you must stop by the Parking & Transportation office to purchase a temporary one-day scratcher permit.

- To replace your permit, you must fill out the Request for Replacement Permit Form.
- Pay a \$35 nonrefundable permit replacement fee unless a police report is provided, in which case the replacement fee will be waived.
- Permits reported lost or stolen are subject to a permit misuse citation if used to park on campus. *Please note: handwritten notes are not an acceptable substitute for a temporary permit. Vehicles not displaying a permit will be cited.

CITATIONS

pt.berkeley.edu/citations/paying-citations

All citations indicate the violation and fine amount on the citation. Citation recipients have 21 calendar days to either pay or contest the citation.

ELECTRICAL VEHICLE CHARGING STATION

Upper Hearst Parking Structure, Level has two charging stations (a C parking permit is required) Nearby public parking garages offering public charging stations:

- Stadium Garage
- Telegraph-Channing Garage (2450 Durant Avenue)
- Oxford-Fulton Garage (2165 Kittredge Street)
- Rec Sports Facility

WHERE TO PARK

For a comprehensive guide to campus parking, the campus parking map shows all designations of parking lots and campus facilities and their permit requirements. The campus parking map can be found on **pt.berkeley.edu/maps**

CARSHARE

GIG CARSHARE

GIG Carshare is a one-way carsharing service available exclusively in the East Bay. You can search for GIG cars nearby and pay by the mile, by the hour, or by the day! Berkeley, Oakland, Albany, Alameda, OAK airport, and select locations in San Francisco and Sacramento. Parking GIG cars at UC Lots and City of Berkeley is not permitted and violators will be ticketed. Download the app on Google Play or Apple Store to instantly find a car near you and unlock with your phone. For more information, visit gigcarshare.com

ZIPCAR

A carsharing service that allows users to rent cars for a low rate. There are over 20 zipcar locations within the city of Berkeley, San Francisco and Oakland. User fees include gas, insurance, a reserved parking spot on UC Lots, free miles and satellite radio. Students are eligible for a discounted student membership! For more information, visit **zipcar.com**

ENTERPRISE

The official rental car company used by UC Berkeley administrators, alumni and the Cal Athletics department. Enterprise Rent-A-Car offers discounted rates to Cal students, faculty and staff. The closest pickup location is on Cedar and San Pablo. More information on renting Enterprise vehicles can be found on **property.berkeley.edu/fleet/enterprise-rent-car**





We'll pick you up.™



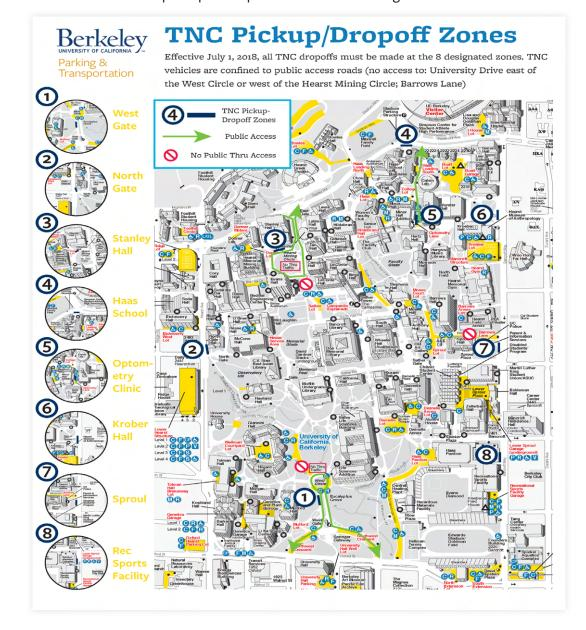
RIDE-HAILING

If you decide to use Lyft or Uber on campus, you will need to be picked up or dropped off at one of eight pick up/drop off zones across campus. These areas are designed to improve safety, efficiency, and improved circulation in and out of campus. These pick up and drop off zones in clockwise order are located at:

- 1. West Gate/ Eucalyptus Grove (the top-left most point)
- 2. North Gate
- 3. Hearst Mining Circle (Stanley Hall)
- 4. Haas School of Business
- 5. Optometry Department
- 6. College of Law/ Kroeber Halls (Bancroft and College)
- 7. RecSports Facility
- 8. Sproul Plaza (Bancroft Way east of Telegraph)

Remember there is only a 3 minute drop off time limit at each of these pickup locations! For a more detailed map of pickup and dropoff zones, visit pt.berkeley.edu/PUZ

No other locations can be used for pick-up or drop-off other than the designated ones listed above.

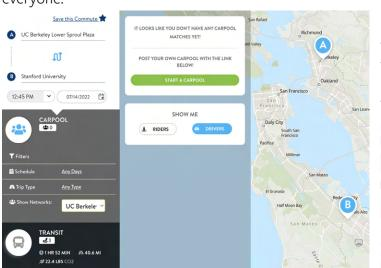


BERKELEY MOVES!

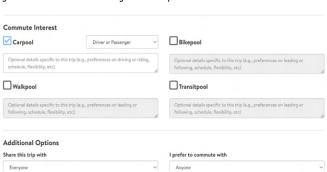
BerkeleyMoves! is UC Berkeley's official ridematching and trip-planning platform. Since it is an internal and closed network, you will only be sharing rides to and from campus with other students, staff, and faculty. To register for a BerkeleyMoves account, visit **cal.rideamigos.com**

COMMUTE OPTIONS

BerkeleyMoves! is an internal closed ridematching platform for students, staff, and faculty. You can search for recurring commute options from addresses within the Bay Area, as well as one-time trips to and from SoCal during holidays and school breaks. The search results will yield a variety of transit options to accomdate everyone.



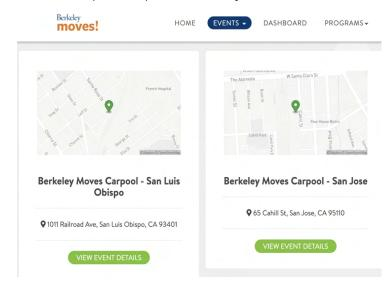
You can personalize the commute options to suit your needs by modifying departure times noting your preference of being the driver or passenger. There is also flexibility to choose which network you want to share your trip with.



EVENTS

For travel during holidays/school breaks, major events, and in the weeks leading up to the start of every semester, BerkeleyMoves! offers "events", which are a one-stop centralized posting for all carpool trips to and from the specified location.

- Filter events based on origin point and occasion
- Select date of departure
- Find carpools trips that match your selection



TRANSITPOOL

Transitpools operate similar to carpools, as groups of people going to the same place - except on transit, not driving. You can setup a transitpool inside BerkeleyMoves! by clicking on transit as your preffered commute option > transitpools > start a transitpool.

MONTHLY SAVINGS AND LEADERBOARD

BerkeleyMoves! aims to incentivize the campus community to reduce their carbon footprint by taking alternative transportation. You can track your total commute expense savings, non-SOV trips, calories burned and carbon emissions reduced. You can also unlock achievements and see how your commute behavior compares with the rest of your network.

PRIZES

There is a monthly raffle open to all eligible BerkeleyMoves! account holders. When you log 6 or more trips, you will be automatically entered into a raffle! Prizes range from gift cards to t-shirts. Keep your eyes peeled for big prizes like a pair of headphones or backpacks!

BERKELEY MOVES! FAQ

How does Berkeley Moves! work?

The website analyzes your commute information to match you with other users as well as various trip plans between campus and home.

What modes of transportation are offered on Berkeley Moves?

The modes offered include carpool, transit, bike, or walking.

If I wanted to go visit family away from Berkeley, can I post a long-distance commute on Berkeley Moves? Yes. Be sure to include either a specific address in your favorite trip, or an area closest to your destination, such as a mall, railroad station, bus terminal, city hall, etc.

How do I contact matches?

You'll see a "connect button". Once you connect, the message gets sent directly through to their email. Through email, you can then discuss carpooling arrangements.

Do I have to pay a fee to register?

Registration is free and only takes a few minutes. If your commute situation changes, you can edit or delete your account at any time. Please note that UC Berkeley Parking & Transportation Department does not hire carpool drivers. Carpool participants are sharing commuter resources and/or taking turns driving.

What information do I need to provide?

First and last name, email, gender, home address, destination address, and commute times. An address can either be on campus, at work away from campus, or a different location elsewhere (Lake Tahoe, Stockton, Los Angeles, etc.).

Who has access to my information?

Other users do not see or have access to your last name, home address, or email address. We do not share your personal information with 3rd parties.

Can I customize my matching parameters?

Berkeley Moves! has filters that allow you to narrow your search to colleagues and fellow carpool riders, such as non-smokers, and same gender riders. If you indicate that you are unable to drive, the site will only match you with others who are willing to drive.

What if I don't see any trips that match what I am looking for?

Don't be discouraged! Be sure to double check your commute profile by clicking (and editing) "View my commute" in the right-hand side under "favorite trips." New users are being registered through Berkeley Moves! daily - be sure to check our website daily.

How can I share my commute with the campus community?

You can tweet your rideamigos commute trip link, as well as ability to share your carpool ID (this shows once you create event/carpool trip) so that others can view your trip information. If you post on social media (Facebook or Twitter), be sure to include the six-character code attached to your post.

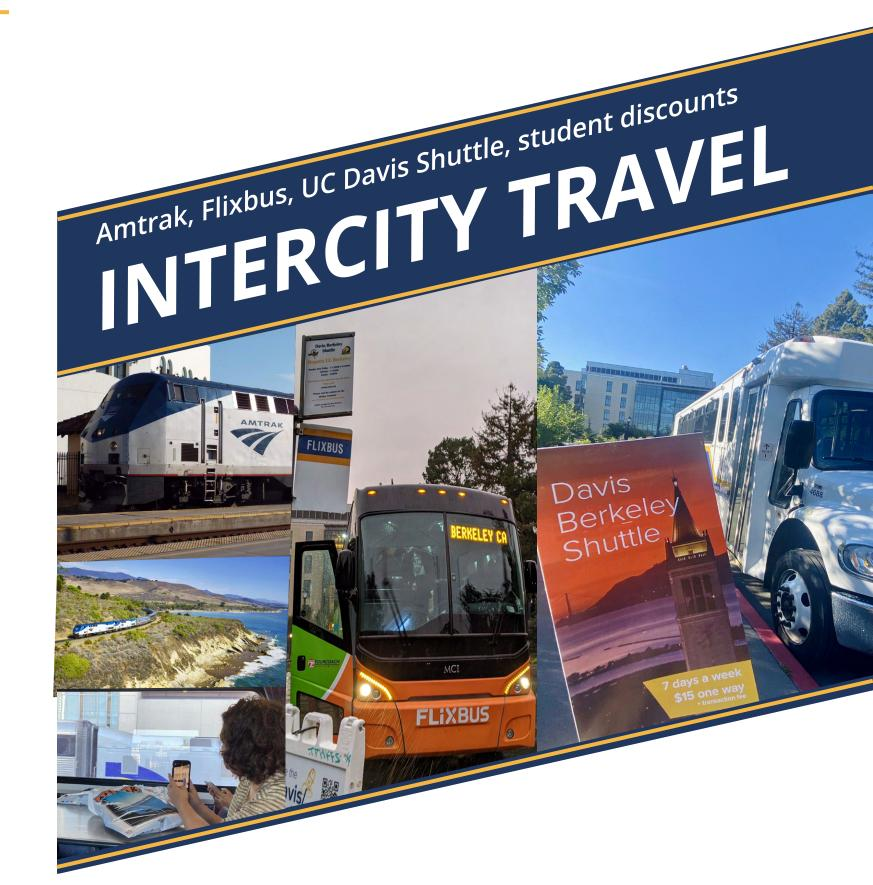
What is the difference between my account profile and my commute profile(s)?

Your account profile contains information about you such as name, email, password, notification settings.

Your commute profile contains information about your commute such as times and locations. You have only one account profile, but can have multiple commute profiles; for example, if you have two jobs. Because they are independent, changes made to account profile do not affect the commute profile(s) and vice/versa.

What is BerkeleyMoves role regarding carpools?

Beyond matching users, Berkeley Moves has no involvement in the operation of a carpool group. It is up to the participants to determine meeting location(s), times, who will drive, costsharing arrangements, etc. All users will assume responsibility between messaging and riding, but UC Berkeley reminds all users to be vigilant with their surroundings and trust. Be sure to call 911 if you feel threatened.



INTERCITY TRAVEL: AMTRAK

Amtrak, the national rail operator, has four train routes that pass through the Bay Area. If you're from anywhere outside of the Bay Area (Redding, Modesto, Merced, Bakersfield, SLO, LA, San Diego, Sacramento, Santa Barbara, or San Jose) taking Amtrak may be a convenient method of transportation to get to and from home during vacations. Amtrak can often be more cost efficient than driving or flying and provides you with some of the best views of the state and the country.

STUDENT DISCOUNTS

10% Student discounts on tickets are available for most routes to students who have a student advantage card. Students are eligible to receive a 15% discount on their train ticket by using the promotion code V₃₅₃ on the Amtrak booking website, a station Quik-Trak machine, or a ticket agent at a staffed station or from a conductor if you board a train at an unstaffed station. Passengers must have a valid Student ID. For more information, visit amtrak.com/deals



AMTRAK ROUTES AND DESTINATIONS:

Coast Starlight

- Seattle
- Portland
- Sacramento
- Los Angeles

Capital Corridor

- Auburn
- Sacramento
- Emeryville
- Oakland
- San Jose

San Joaquins

- San Francisco Bay Area
- Sacramento
- Bakersfield
- Southern California

Zephyr

- Oakland
- Chicago
- Omaha
- Denver
- Salt Lake City

SF Bay Area and Northern California Capitol Corridor McKinleyville o Redding Connecting Rail Sacramento **Emeryville** Oakland-San Francisco Paso Robles San Luis Obispo Bakersfield To Santa Barbara-Los Angeles

INTERCITY TRAVEL: UC DAVIS SHUTTLE, FLIX BUS

UC DAVIS SHUTTLE BUS

The UC Davis shuttle bus connects the Berkeley campus to Davis at a low cost to students, staff, and faculty. Tickets must be purchased in advance, and are \$12 one-way for an estimated hour-and-a-half long ride. The bus includes free wifi, and passengers are allowed two carry-on items. For more information, visit berkbus.ucdavis.edu

Pickup/Dropoff locations are:

- Berkeley: West Gate Entrance on West Crescent Circle
- Davis: South Side of Shields Library facing the art building

FLIXBUS

FlixBus now offers affordable and comfortable bus travel on the West Coast! Travel onboard green buses to explore cities like Los Angeles, San Diego, Las Vegas, Phoenix and many more. With unbeatable prices, comfortable seats and free Wi-Fi, traveling by bus has never been easier. Enjoy a stress-free ride thanks to a simple booking process, conveniently located bus stops and experienced drivers that will bring you safely to your destination. Rides start at \$4.99! To learn more, visit flixbus.com



UC Davis Shuttle and FlixBus pick up and drop off location is on West Crescent Lawn near Li Ka Shing, at the intersection of University Ave. and Oxford St.





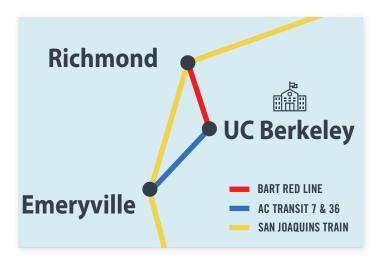


AMTRAK SAN JOAQUINS

UC Berkeley students from all over California can easily get to and from campus with Amtrak San Joaquins! Whether you are going back home for the holidays or planning a trip outside the Bay Area for the weekend, you can count on Amtrak San Joaquins' extensive rail and Thruway Bus network to get you where you need to go and back in a safe, affordable, and convenient way.







Schedules

With convenient schedules, Amtrak San Joaquins offers a stress-free way to get around the state. Check out our Richmond and Emeryville station schedules and plan your next trip!

NORTHBOUND	711	713	715	717	719
Richmond	9:55AM	1:55PM	5:56PM	7:56PM	9:57PM
Emeryville	10:10AM	2:15PM	6:15PM	8:16PM	10:18PM

SOUTHBOUND	710	712	714	716	718
Emeryville	7:46AM	9:46AM	11:46AM	1:46PM	5:46PM
Richmond	7:54AM	9:54AM	11:55AM	1:55PM	5:54PM

Getting to Campus from Amtrak San Joaquins

Emeryville Station:

Take a quick 4-minute walk to Christie Avenue & 59th Street to catch the AC Transit Line 36 bus to UC Berkeley. Or walk to 59th & Horton to Catch AC Transit Line 7 bus to El Cerrito Del Norte BART

Your bus stop: Durant and Telegraph Avenue (Line 36) or Bancroft and Telegraph (Line 7) steps away from campus

Richmond Station: Transfer over to BART's Red Line. direction SFO, located at the same station

Your stop: Downtown Berkeley BART station, just a short 5-minute walk to campus

Amenities

Amtrak San Joaquins offers tons of great benefits to make your trip relaxing and comfortable. Take advantage of our free Wi-fi portal that allows you to finish assignments or ease some stress with our selection of free movies! You can also grab snacks and drinks from the Café Car, stretch your legs thanks to spacious seating, bring your bike on board, and more!

Book your trip today with two great ways to save! Get 30% off tickets with our 6TIX Student Pass or 15% off with our Student Discount by using the code V353. Scan the QR code or follow the link below to learn more about our student discounts!

https://amtraksanjoaquins.com/promotion/student-travel/







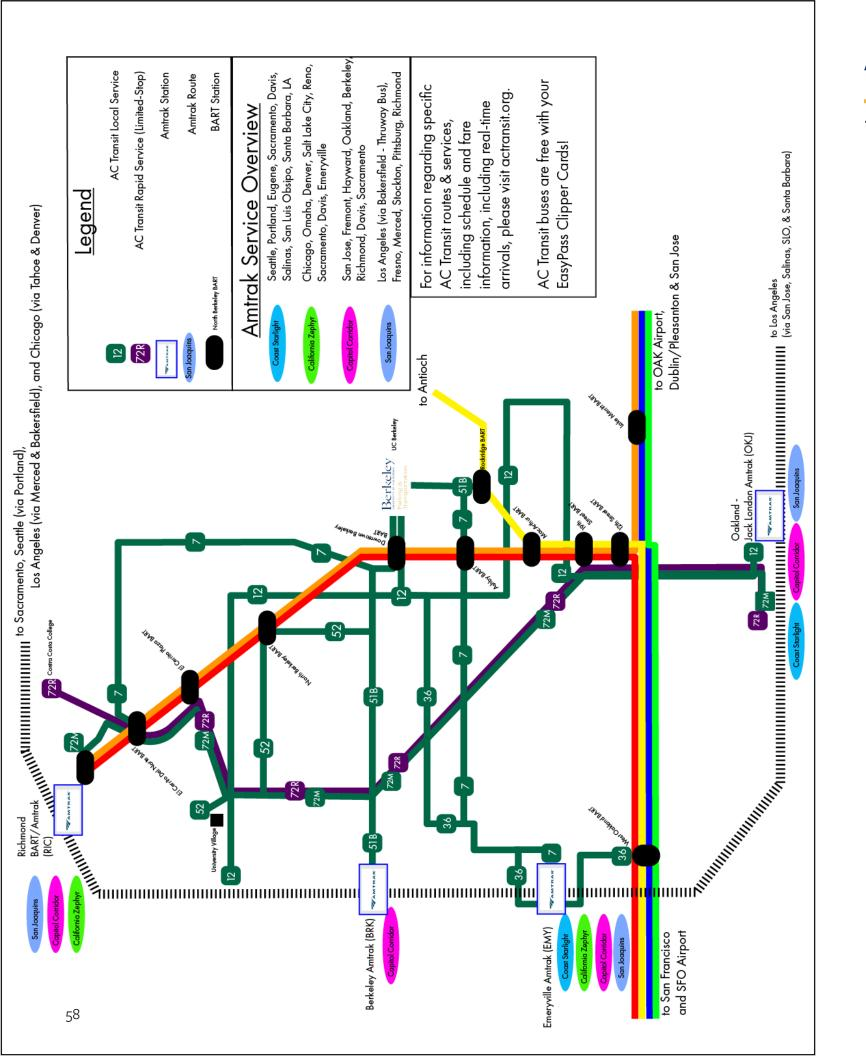












APPS TO DOWNLOAD

TRIP-PLANNING APPS



Berkeley App

Transit information for Bear Transit, visitor parking, accessibility/Loop Service, bike Information, and Bear Walk



The LOOP

Locate LOOP pick up locations. Only registered DSP students may request a ride with The Loop



Transit

Provides maps, service schedules, and real time information for BART, MUNI, AC Transit, Bear Transit, and over 135+ cities nationwide



Mooveit

Get live real-time alerts, service updates, transit disruptions and more. Maps and service lines for AC Transit, BART, MUNI, and Ferries.



Citymapper

Multimodal overview of transit with features that track trains, ferries, trams, and almost all kinds of public transportation.



Commute Tracker

Connect with commuters in your area and carpool or transitpool through BerkeleyMoves!



Electric scootershare apps, used to find, unlock and lock shared devices:





Link





Lyf

Use for ridehailing and to find, unlock, and return Bay Wheels bikes to bikeshare hubs.

LONG DISTANCE TRAVEL APPS



FlixBus App

Book your intercity travel destinations and plan your trip for the holidays going home.



Amtrak App

Plan and book your long distance train trips.

REGIONAL TRANSIT APPS



AC Transi

Plan, ride, and connect with AC Transit with features such as real-time predictions, contactless fare payment, and direct access to customer service.



BART

The official BART app offers information for trip planning, real time departures, advisories and more



Clipper

Manage your clipper card account on the app from your phone. Add value to your card, view your history, and plan your trips!

Parking & Transportation Services

1995 University Avenue, Suite 110 Berkeley, CA 94704-5746

Parking Customer Service Hours: 7:30 a.m. - 4:00 p.m Phone Number: (510) 643-7701 Website: Pt.berkeley.edu

@berkeleymoves on Instagram, Twitter, and TikTok facebook.com/BerkeleyMovesUC Linkedin: www.linkedin.com/company/berkeleymovesuc

Contact Information:

Customer Service & Permit Services: prktrans@berkeley.edu Special Events: eventprk@berkeley.edu Citations Services & Appeals: ucappeal@berkeley.edu Alternative Transportation: berkeleymoves@berkeley.edu

Hiring Opportunities with Special Events:

Now hiring Parking Attendees, Loop Drivers, & Kiosk Attendants for campus events such as Cal Football, Basketball, Greek Theatre/Zellerbach Hall, Cal Day, Campus Commencement.

Pay: \$18./Hour with Work-Study available.

Email leaders250@gmail.com for more information!



© 2017 UC Regents, all rights reserved